Hunting Club Land

T66 R17 SEC 17 Orr, MN 55771

Inquiry Number: 3034656.2s

April 08, 2011

The EDR Radius Map™ Report with GeoCheck®

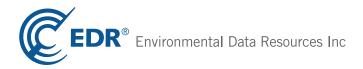


TABLE OF CONTENTS

SECTION	PAGE
Executive Summary	ES1
Overview Map.	2
Detail Map.	
Map Findings Summary	4
Map Findings.	7
Orphan Summary	
Government Records Searched/Data Currency Tracking.	GR-1
GEOCHECK ADDENDUM	
Physical Setting Source Addendum	A-1
Physical Setting Source Summary	A-2
Physical Setting Source Map.	A-7
Physical Setting Source Map Findings.	A-8
Physical Setting Source Records Searched	

Thank you for your business.Please contact EDR at 1-800-352-0050 with any questions or comments.

Disclaimer - Copyright and Trademark Notice

This Report contains certain information obtained from a variety of public and other sources reasonably available to Environmental Data Resources, Inc. It cannot be concluded from this Report that coverage information for the target and surrounding properties does not exist from other sources. NO WARRANTY EXPRESSED OR IMPLIED, IS MADE WHATSOEVER IN CONNECTION WITH THIS REPORT. ENVIRONMENTAL DATA RESOURCES, INC. SPECIFICALLY DISCLAIMS THE MAKING OF ANY SUCH WARRANTIES, INCLUDING WITHOUT LIMITATION, MERCHANTABILITY OR FITNESS FOR A PARTICULAR USE OR PURPOSE. ALL RISK IS ASSUMED BY THE USER. IN NO EVENT SHALL ENVIRONMENTAL DATA RESOURCES, INC. BE LIABLE TO ANYONE, WHETHER ARISING OUT OF ERRORS OR OMISSIONS, NEGLIGENCE, ACCIDENT OR ANY OTHER CAUSE, FOR ANY LOSS OF DAMAGE, INCLUDING, WITHOUT LIMITATION, SPECIAL, INCIDENTAL, CONSEQUENTIAL, OR EXEMPLARY DAMAGES. ANY LIABILITY ON THE PART OF ENVIRONMENTAL DATA RESOURCES, INC. IS STRICTLY LIMITED TO A REFUND OF THE AMOUNT PAID FOR THIS REPORT. Purchaser accepts this Report "AS IS". Any analyses, estimates, ratings, environmental risk levels or risk codes provided in this Report are provided for illustrative purposes only, and are not intended to provide, nor should they be interpreted as providing any facts regarding, or prediction or forecast of, any environmental risk for any property. Only a Phase I Environmental Site Assessment performed by an environmental professional can provide information regarding the environmental risk for any property. Additionally, the information provided in this Report is not to be construed as legal advice.

Copyright 2011 by Environmental Data Resources, Inc. All rights reserved. Reproduction in any media or format, in whole or in part, of any report or map of Environmental Data Resources, Inc., or its affiliates, is prohibited without prior written permission.

EDR and its logos (including Sanborn and Sanborn Map) are trademarks of Environmental Data Resources, Inc. or its affiliates. All other trademarks used herein are the property of their respective owners.

A search of available environmental records was conducted by Environmental Data Resources, Inc (EDR). The report was designed to assist parties seeking to meet the search requirements of EPA's Standards and Practices for All Appropriate Inquiries (40 CFR Part 312), the ASTM Standard Practice for Environmental Site Assessments (E 1527-05) or custom requirements developed for the evaluation of environmental risk associated with a parcel of real estate.

TARGET PROPERTY INFORMATION

ADDRESS

T66 R17 SEC 17 ORR, MN 55771

COORDINATES

Latitude (North): 48.202300 - 48° 12' 8.3" Longitude (West): 92.556700 - 92° 33' 24.1"

Universal Tranverse Mercator: Zone 15 UTM X (Meters): 532939.7 UTM Y (Meters): 5338661.5

Elevation: 1218 ft. above sea level

USGS TOPOGRAPHIC MAP ASSOCIATED WITH TARGET PROPERTY

Target Property Map: 48092-B5 KABUSTASA LAKE, MN

Most Recent Revision: 1986

TARGET PROPERTY SEARCH RESULTS

The target property was not listed in any of the databases searched by EDR.

DATABASES WITH NO MAPPED SITES

No mapped sites were found in EDR's search of available ("reasonably ascertainable ") government records either on the target property or within the search radius around the target property for the following databases:

STANDARD ENVIRONMENTAL RECORDS

Federal NPL site list

NPL..... National Priority List

Proposed NPL..... Proposed National Priority List Sites

NPL LIENS..... Federal Superfund Liens

Federal Delisted NPL site list

Delisted NPL..... National Priority List Deletions

Federal CERCLIS list FEDERAL FACILITY..... Federal Facility Site Information listing Federal CERCLIS NFRAP site List CERC-NFRAP..... CERCLIS No Further Remedial Action Planned Federal RCRA CORRACTS facilities list CORRACTS...... Corrective Action Report Federal RCRA non-CORRACTS TSD facilities list RCRA-TSDF...... RCRA - Treatment, Storage and Disposal Federal RCRA generators list RCRA-LQG..... RCRA - Large Quantity Generators RCRA-SQG..... RCRA - Small Quantity Generators RCRA-CESQG...... RCRA - Conditionally Exempt Small Quantity Generator Federal institutional controls / engineering controls registries US ENG CONTROLS..... Engineering Controls Sites List US INST CONTROL..... Sites with Institutional Controls Federal ERNS list ERNS..... Emergency Response Notification System State- and tribal - equivalent NPL MN PLP..... Permanent List of Priorities State- and tribal - equivalent CERCLIS SHWS......Superfund Site Information Listing State and tribal landfill and/or solid waste disposal site lists SWF/LF..... Permitted Solid Waste Disposal Facilities State and tribal leaking storage tank lists LUST..... Leak Sites LAST.....Leaking Aboveground Storage Tanks INDIAN LUST..... Leaking Underground Storage Tanks on Indian Land

State and tribal registered storage tank lists

UST...... Underground Storage Tank Database

AST..... Aboveground Storage Tanks

INDIAN UST..... Underground Storage Tanks on Indian Land

FEMA UST...... Underground Storage Tank Listing

State and tribal institutional control / engineering control registries

INST CONTROL..... Site Remediation Section Database

State and tribal voluntary cleanup sites

VIC...... Voluntary Investigation and Cleanup Program

INDIAN VCP..... Voluntary Cleanup Priority Listing

State and tribal Brownfields sites

BROWNFIELDS..... Petroleum Brownfields Program Sites

ADDITIONAL ENVIRONMENTAL RECORDS

Local Brownfield lists

US BROWNFIELDS..... A Listing of Brownfields Sites

Local Lists of Landfill / Solid Waste Disposal Sites

ODI...... Open Dump Inventory

DEBRIS REGION 9..... Torres Martinez Reservation Illegal Dump Site Locations

SWRCY..... Recycling Facilities

INDIAN ODI_____ Report on the Status of Open Dumps on Indian Lands

Local Lists of Hazardous waste / Contaminated Sites

US CDL..... Clandestine Drug Labs

SRS...... Site Remediation Section Database MN DEL PLP...... Delisted Permanent List of Priorities

CDL..... Clandestine Drug Labs

US HIST CDL..... National Clandestine Laboratory Register

Local Land Records

LIENS 2..... CERCLA Lien Information

LUCIS.....Land Use Control Information System

LIENS..... Environmental Liens

Records of Emergency Release Reports

HMIRS..... Hazardous Materials Information Reporting System

SPILLS..... Spills Database

AGSPILLS..... Department of Agriculture Spills

Other Ascertainable Records

RCRA-NonGen______RCRA - Non Generators
DOT OPS______Incident and Accident Data

DOD....... Department of Defense Sites FUDS....... Formerly Used Defense Sites

CONSENT..... Superfund (CERCLA) Consent Decrees

TRIS...... Toxic Chemical Release Inventory System

TSCA...... Toxic Substances Control Act

Act)/TSCA (Toxic Substances Control Act)

HIST FTTS..... FIFRA/TSCA Tracking System Administrative Case Listing

SSTS..... Section 7 Tracking Systems

ICIS_______Integrated Compliance Information System
PADS______PCB Activity Database System
MLTS______Material Licensing Tracking System

RADINFO...... Radiation Information Database
FINDS...... Facility Index System/Facility Registry System

ENF......Generators Associated with Enforcement Logs

MN HWS Permit Active TSD Facilities
AIRS Permit Contact List
TIER 2 Tier 2 Facility Listing
INDIAN RESERV Indian Reservations

SCRD DRYCLEANERS...... State Coalition for Remediation of Drycleaners Listing

PCB TRANSFORMER...... PCB Transformer Registration Database

COAL ASH EPA..... Coal Combustion Residues Surface Impoundments List

COAL ASH DOE..... Sleam-Electric Plan Operation Data

MDA LIS...... Licensing Information System Database Listing AGVIC....... Agricultural Voluntary Investigation & Cleanup Listing

WIMN...... What's In My Neighborhood COAL ASH..... Coal Ash Disposal Site Listing

EDR PROPRIETARY RECORDS

EDR Proprietary Records

Manufactured Gas Plants..... EDR Proprietary Manufactured Gas Plants

SURROUNDING SITES: SEARCH RESULTS

Surrounding sites were not identified.

Unmappable (orphan) sites are not considered in the foregoing analysis.

Due to poor or inadequate address information, the following sites were not mapped. Count: 11 records.

Site Name Database(s)

SPORTSMANS LAST CHANCE
DISPOSAL SITE FOR MNDOT PROJECT 36

DAM SUPPER CLUB

HALL PBR

DNR-NETT LAKE/ORR PESTICIDE SITE

ORR SANITARY LANDFILL DAM SUPPER CLUB SPORTSMANS LAST CHANCE

PORTAGE INN

DANIELS RANDY GLENDALE SALE AND SERVICE SHWS, SRS SWF/LF

SWF/LF, WIMN

LUST UST

WIMN

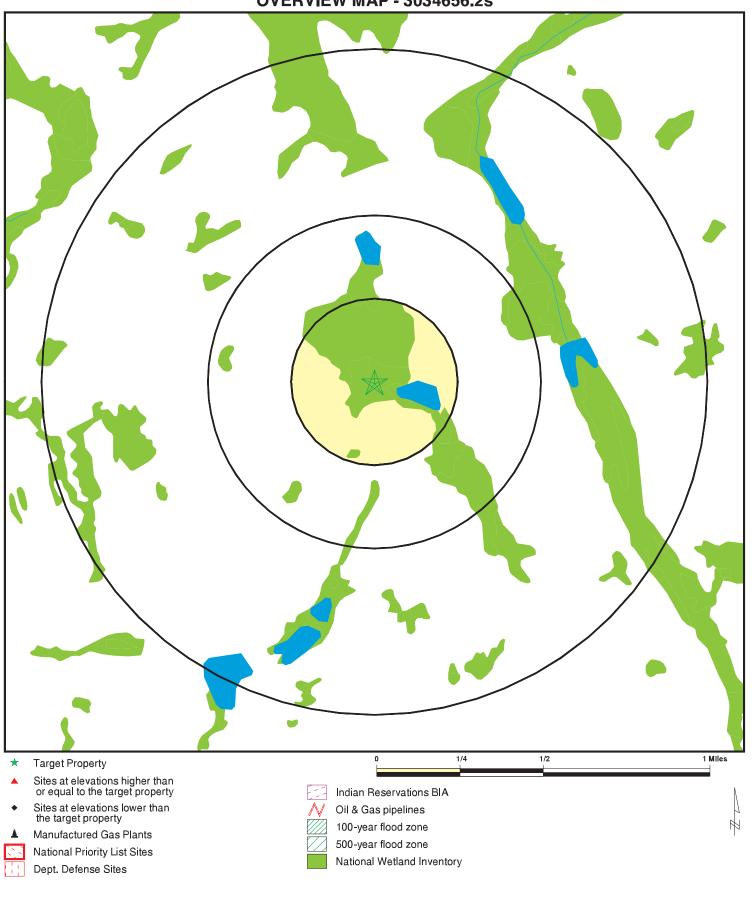
WIMN

WIMN

RCRA-NonGen

RCRA-NonGen, FINDS RCRA-CESQG, FINDS

OVERVIEW MAP - 3034656.2s



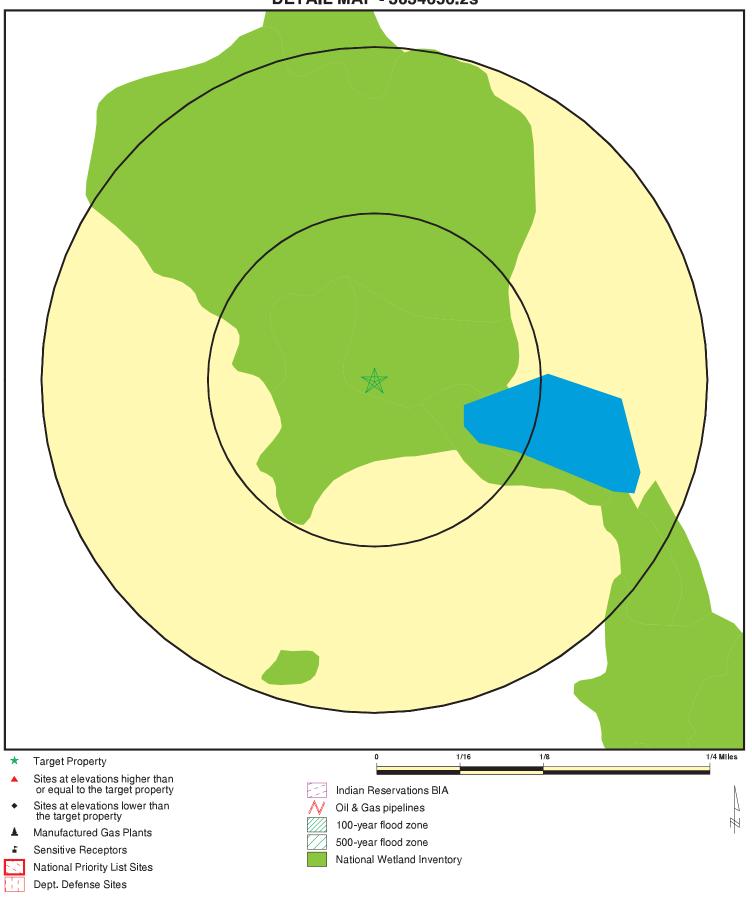
SITE NAME: Hunting Club Land ADDRESS: 766 R17 SEC 17 Orr MN 55771 LAT/LONG: 48.2023 / 92.5567

Polymet Mining Incorporated Kevin Pylka 3034656.2s CLIENT: CONTACT:

INQUIRY#:

DATE: April 08, 2011 8:48 am

DETAIL MAP - 3034656.2s



SITE NAME: Hunting Club Land ADDRESS: T66 R17 SEC 17 Orr MN 55771

LAT/LONG: 48.2023 / 92.5567 CLIENT: CONTACT: Polymet Mining Incorporated

Kevin Pylka 3034656.2s INQUIRY#:

DATE: April 08, 2011 8:48 am

Copyright © 2011 EDR, Inc. © 2010 Tele Atlas Rel. 07/2009.

MAP FINDINGS SUMMARY

Database	Target Property	Search Distance (Miles)	< 1/8	1/8 - 1/4	1/4 - 1/2	1/2 - 1	>1	Total Plotted		
STANDARD ENVIRONMENTAL RECORDS										
Federal NPL site list										
NPL Proposed NPL NPL LIENS		1.000 1.000 TP	0 0 NR	0 0 NR	0 0 NR	0 0 NR	NR NR NR	0 0 0		
Federal Delisted NPL sit	e list									
Delisted NPL		1.000	0	0	0	0	NR	0		
Federal CERCLIS list										
CERCLIS FEDERAL FACILITY		0.500 1.000	0 0	0 0	0 0	NR 0	NR NR	0 0		
Federal CERCLIS NFRAI	P site List									
CERC-NFRAP		0.500	0	0	0	NR	NR	0		
Federal RCRA CORRAC	TS facilities lis	st								
CORRACTS		1.000	0	0	0	0	NR	0		
Federal RCRA non-COR	RACTS TSD fa	acilities list								
RCRA-TSDF		0.500	0	0	0	NR	NR	0		
Federal RCRA generator	rs list									
RCRA-LQG RCRA-SQG RCRA-CESQG		0.250 0.250 0.250	0 0 0	0 0 0	NR NR NR	NR NR NR	NR NR NR	0 0 0		
Federal institutional con engineering controls reg										
US ENG CONTROLS US INST CONTROL		0.500 0.500	0 0	0 0	0 0	NR NR	NR NR	0 0		
Federal ERNS list										
ERNS		TP	NR	NR	NR	NR	NR	0		
State- and tribal - equiva	lent NPL									
MN PLP		1.000	0	0	0	0	NR	0		
State- and tribal - equiva	lent CERCLIS	;								
SHWS		1.000	0	0	0	0	NR	0		
State and tribal landfill a solid waste disposal site										
SWF/LF LCP UNPERM LF		0.500 0.500 0.500	0 0 0	0 0 0	0 0 0	NR NR NR	NR NR NR	0 0 0		
State and tribal leaking s	storage tank li	ists								
LUST		0.500	0	0	0	NR	NR	0		

MAP FINDINGS SUMMARY

Database	Target Property	Search Distance (Miles)	< 1/8	1/8 - 1/4	1/4 - 1/2	1/2 - 1	> 1	Total Plotted
LAST INDIAN LUST		0.500 0.500	0	0 0	0 0	NR NR	NR NR	0 0
State and tribal register	ed storage tai	nk lists						
UST AST INDIAN UST FEMA UST		0.250 0.250 0.250 0.250	0 0 0 0	0 0 0	NR NR NR NR	NR NR NR NR	NR NR NR NR	0 0 0
State and tribal institution control / engineering co		es						
INST CONTROL		0.500	0	0	0	NR	NR	0
State and tribal voluntar	ry cleanup site	es						
VIC INDIAN VCP		0.500 0.500	0 0	0 0	0 0	NR NR	NR NR	0 0
State and tribal Brownfi	elds sites							
BROWNFIELDS		0.500	0	0	0	NR	NR	0
ADDITIONAL ENVIRONME	NTAL RECORD	<u>s</u>						
Local Brownfield lists								
US BROWNFIELDS		0.500	0	0	0	NR	NR	0
Local Lists of Landfill / Waste Disposal Sites	Solid							
ODI DEBRIS REGION 9 SWRCY INDIAN ODI		0.500 0.500 0.500 0.500	0 0 0 0	0 0 0	0 0 0	NR NR NR NR	NR NR NR NR	0 0 0
Local Lists of Hazardou Contaminated Sites	s waste /							
US CDL SRS MN DEL PLP CDL US HIST CDL		TP 0.500 1.000 TP TP	NR 0 0 NR NR	NR 0 0 NR NR	NR 0 0 NR NR	NR NR 0 NR NR	NR NR NR NR NR	0 0 0 0
Local Land Records								
LIENS 2 LUCIS LIENS		TP 0.500 TP	NR 0 NR	NR 0 NR	NR 0 NR	NR NR NR	NR NR NR	0 0 0
Records of Emergency	Release Repo	orts						
HMIRS SPILLS AGSPILLS		TP TP TP	NR NR NR	NR NR NR	NR NR NR	NR NR NR	NR NR NR	0 0 0
Other Ascertainable Rec	cords							
RCRA-NonGen		0.250	0	0	NR	NR	NR	0

MAP FINDINGS SUMMARY

Database	Target Property	Search Distance (Miles)	< 1/8	1/8 - 1/4	1/4 - 1/2	1/2 - 1	> 1	Total Plotted
		<u>· </u>						
DOT OPS		TP	NR	NR	NR	NR	NR	0
DOD		1.000	0	0	0	0	NR	0
FUDS		1.000	0	0	0	0	NR	0
CONSENT ROD		1.000	0 0	0 0	0	0 0	NR NB	0
UMTRA		1.000 0.500	0	0	0 0	NR	NR NR	0 0
MINES		0.250	0	0	NR	NR	NR	0
TRIS		0.230 TP	NR	NR	NR	NR	NR	0
TSCA		TP	NR	NR	NR	NR	NR	0
FTTS		TP	NR	NR	NR	NR	NR	Ö
HIST FTTS		TP	NR	NR	NR	NR	NR	Ö
SSTS		TP	NR	NR	NR	NR	NR	0
ICIS		TP	NR	NR	NR	NR	NR	0
PADS		TP	NR	NR	NR	NR	NR	0
MLTS		TP	NR	NR	NR	NR	NR	0
RADINFO		TP	NR	NR	NR	NR	NR	0
FINDS		TP	NR	NR	NR	NR	NR	0
RAATS		TP	NR	NR	NR	NR	NR	0
MN LS		0.500	0	0	0	NR	NR	0
BULK		0.250	0	0	NR	NR	NR	0
MANIFEST		0.250	0	0	NR	NR	NR	0
DRYCLEANERS ENF		0.250 TP	0 NR	0 NR	NR NR	NR NR	NR NR	0 0
MN HWS Permit		1.000	0	0	0	0	NR	0
AIRS		TP	NR	NR	NR	NR	NR	0
TIER 2		TP	NR	NR	NR	NR	NR	0
INDIAN RESERV		1.000	0	0	0	0	NR	Ö
SCRD DRYCLEANERS		0.500	0	0	0	NR	NR	0
PCB TRANSFORMER		TP	NR	NR	NR	NR	NR	0
COAL ASH EPA		0.500	0	0	0	NR	NR	0
COAL ASH DOE		TP	NR	NR	NR	NR	NR	0
MDA LIS		0.250	0	0	NR	NR	NR	0
AGVIC		0.500	0	0	0	NR	NR	0
WIMN		0.500	0	0	0	NR	NR	0
COAL ASH		0.500	0	0	0	NR	NR	0
EDR PROPRIETARY RECOR	RDS							
EDR Proprietary Records	s							
Manufactured Gas Plants		1.000	0	0	0	0	NR	0

NOTES:

TP = Target Property

NR = Not Requested at this Search Distance

Sites may be listed in more than one database

Map ID		MAP FINDINGS		
Direction			ı	EDD 10 11 1
Distance				EDR ID Number
Elevation	Site		Database(s)	EPA ID Number

NO SITES FOUND

Count: 11 records. ORPHAN SUMMARY

City	EDR ID	Site Name	Site Address	Zip	Database(s)
BUYCK	1000169900	PORTAGE INN	HIGHWAY 23 E OF ORR 16 M	55771	RCRA-NonGen
BUYCK	1000249231	DANIELS RANDY	HWY 23 E OF ORR	55771	RCRA-NonGen, FINDS
BUYCK	U000275325	SPORTSMANS LAST CHANCE	RT 3	55771	UST
BUYCK	S110441732	SPORTSMANS LAST CHANCE	RT 3	55771	WIMN
NETT LAKE	S110430086	DISPOSAL SITE FOR MNDOT PROJECT 36	HWY 65	55771	WIMN
ORR	S106784322	DNR-NETT LAKE/ORR PESTICIDE SITE	SE 1ST & S22 T64N	55771	SHWS, SRS
ORR	1000310182	GLENDALE SALE AND SERVICE	1 MI S OF ORR ON HWY 53	55771	RCRA-CESQG, FINDS
ORR	S106404612	ORR SANITARY LANDFILL	SEE LOCATION DESCRIPTION		SWF/LF
ORR	S106548388	DAM SUPPER CLUB	USHY 53		LUST
ORR	S110429699	DAM SUPPER CLUB	USHY 53	55771	WIMN
ORR	S107469617	HALL PBR	4521 VIDMAR RD	55771	SWF/LF, WIMN

To maintain currency of the following federal and state databases, EDR contacts the appropriate governmental agency on a monthly or quarterly basis, as required.

Number of Days to Update: Provides confirmation that EDR is reporting records that have been updated within 90 days from the date the government agency made the information available to the public.

STANDARD ENVIRONMENTAL RECORDS

Federal NPL site list

NPL: National Priority List

National Priorities List (Superfund). The NPL is a subset of CERCLIS and identifies over 1,200 sites for priority cleanup under the Superfund Program. NPL sites may encompass relatively large areas. As such, EDR provides polygon coverage for over 1,000 NPL site boundaries produced by EPA's Environmental Photographic Interpretation Center (EPIC) and regional EPA offices.

Date of Government Version: 12/31/2010 Source: EPA
Date Data Arrived at EDR: 01/13/2011 Telephone: N/A

Number of Days to Update: 15 Next Scheduled EDR Contact: 04/25/2011
Data Release Frequency: Quarterly

NPL Site Boundaries

Sources

EPA's Environmental Photographic Interpretation Center (EPIC)

Telephone: 202-564-7333

EPA Region 1 EPA Region 6

Telephone 617-918-1143 Telephone: 214-655-6659

EPA Region 3 EPA Region 7

Telephone 215-814-5418 Telephone: 913-551-7247

EPA Region 4 EPA Region 8

Telephone 404-562-8033 Telephone: 303-312-6774

EPA Region 5 EPA Region 9

Telephone 312-886-6686 Telephone: 415-947-4246

EPA Region 10

Telephone 206-553-8665

Proposed NPL: Proposed National Priority List Sites

A site that has been proposed for listing on the National Priorities List through the issuance of a proposed rule in the Federal Register. EPA then accepts public comments on the site, responds to the comments, and places on the NPL those sites that continue to meet the requirements for listing.

Date of Government Version: 12/31/2010 Source: EPA
Date Data Arrived at EDR: 01/13/2011 Telephone: N/A

Date Made Active in Reports: 01/28/2011 Last EDR Contact: 01/13/2011

Number of Days to Update: 15 Next Scheduled EDR Contact: 04/25/2011
Data Release Frequency: Quarterly

NPL LIENS: Federal Superfund Liens

Federal Superfund Liens. Under the authority granted the USEPA by CERCLA of 1980, the USEPA has the authority to file liens against real property in order to recover remedial action expenditures or when the property owner received notification of potential liability. USEPA compiles a listing of filed notices of Superfund Liens.

Date of Government Version: 10/15/1991 Date Data Arrived at EDR: 02/02/1994 Date Made Active in Reports: 03/30/1994

Number of Days to Update: 56

Source: EPA Telephone: 202-564-4267 Last EDR Contact: 02/14/2011

Next Scheduled EDR Contact: 05/30/2011 Data Release Frequency: No Update Planned

Federal Delisted NPL site list

DELISTED NPL: National Priority List Deletions

The National Oil and Hazardous Substances Pollution Contingency Plan (NCP) establishes the criteria that the EPA uses to delete sites from the NPL. In accordance with 40 CFR 300.425.(e), sites may be deleted from the NPL where no further response is appropriate.

Date of Government Version: 12/31/2010 Date Data Arrived at EDR: 01/13/2011 Date Made Active in Reports: 01/28/2011

Number of Days to Update: 15

Source: EPA Telephone: N/A

Last EDR Contact: 01/13/2011

Next Scheduled EDR Contact: 04/25/2011 Data Release Frequency: Quarterly

Federal CERCLIS list

CERCLIS: Comprehensive Environmental Response, Compensation, and Liability Information System

CERCLIS contains data on potentially hazardous waste sites that have been reported to the USEPA by states, municipalities, private companies and private persons, pursuant to Section 103 of the Comprehensive Environmental Response, Compensation, and Liability Act (CERCLA). CERCLIS contains sites which are either proposed to or on the National Priorities List (NPL) and sites which are in the screening and assessment phase for possible inclusion on the NPL.

Date of Government Version: 11/30/2010
Date Data Arrived at EDR: 12/30/2010
Date Made Active in Reports: 02/25/2011

Number of Days to Update: 57

Source: EPA

Telephone: 703-412-9810 Last EDR Contact: 03/01/2011

Next Scheduled EDR Contact: 06/13/2011 Data Release Frequency: Quarterly

FEDERAL FACILITY: Federal Facility Site Information listing

A listing of National Priority List (NPL) and Base Realignment and Closure (BRAC) sites found in the Comprehensive Environmental Response, Compensation and Liability Information System (CERCLIS) Database where EPAa??s Federal Facilities Restoration and Reuse Office is involved in cleanup activities.

Date of Government Version: 12/10/2010 Date Data Arrived at EDR: 01/11/2011 Date Made Active in Reports: 02/16/2011

Number of Days to Update: 36

Source: Environmental Protection Agency

Telephone: 703-603-8704 Last EDR Contact: 01/11/2011

Next Scheduled EDR Contact: 04/25/2011 Data Release Frequency: Varies

Federal CERCLIS NFRAP site List

CERCLIS-NFRAP: CERCLIS No Further Remedial Action Planned

Archived sites are sites that have been removed and archived from the inventory of CERCLIS sites. Archived status indicates that, to the best of EPA's knowledge, assessment at a site has been completed and that EPA has determined no further steps will be taken to list this site on the National Priorities List (NPL), unless information indicates this decision was not appropriate or other considerations require a recommendation for listing at a later time. This decision does not necessarily mean that there is no hazard associated with a given site; it only means that, based upon available information, the location is not judged to be a potential NPL site.

Date of Government Version: 10/28/2010 Date Data Arrived at EDR: 12/01/2010 Date Made Active in Reports: 02/25/2011

Number of Days to Update: 86

Source: EPA

Telephone: 703-412-9810 Last EDR Contact: 03/01/2011

Next Scheduled EDR Contact: 06/13/2011 Data Release Frequency: Quarterly

Federal RCRA CORRACTS facilities list

CORRACTS: Corrective Action Report

CORRACTS identifies hazardous waste handlers with RCRA corrective action activity.

Date of Government Version: 05/25/2010 Date Data Arrived at EDR: 06/02/2010 Date Made Active in Reports: 10/04/2010

Number of Days to Update: 124

Source: EPA

Telephone: 800-424-9346 Last EDR Contact: 02/14/2011

Next Scheduled EDR Contact: 05/30/2011 Data Release Frequency: Quarterly

Federal RCRA non-CORRACTS TSD facilities list

RCRA-TSDF: RCRA - Treatment, Storage and Disposal

RCRAInfo is EPA's comprehensive information system, providing access to data supporting the Resource Conservation and Recovery Act (RCRA) of 1976 and the Hazardous and Solid Waste Amendments (HSWA) of 1984. The database includes selective information on sites which generate, transport, store, treat and/or dispose of hazardous waste as defined by the Resource Conservation and Recovery Act (RCRA). Transporters are individuals or entities that move hazardous waste from the generator offsite to a facility that can recycle, treat, store, or dispose of the waste. TSDFs treat, store, or dispose of the waste.

Date of Government Version: 02/17/2010 Date Data Arrived at EDR: 02/19/2010 Date Made Active in Reports: 05/17/2010

Number of Days to Update: 87

Source: Environmental Protection Agency

Telephone: 312-886-6186 Last EDR Contact: 04/05/2011

Next Scheduled EDR Contact: 07/18/2011 Data Release Frequency: Quarterly

Federal RCRA generators list

RCRA-LQG: RCRA - Large Quantity Generators

RCRAInfo is EPA's comprehensive information system, providing access to data supporting the Resource Conservation and Recovery Act (RCRA) of 1976 and the Hazardous and Solid Waste Amendments (HSWA) of 1984. The database includes selective information on sites which generate, transport, store, treat and/or dispose of hazardous waste as defined by the Resource Conservation and Recovery Act (RCRA). Large quantity generators (LQGs) generate over 1,000 kilograms (kg) of hazardous waste, or over 1 kg of acutely hazardous waste per month.

Date of Government Version: 02/17/2010 Date Data Arrived at EDR: 02/19/2010 Date Made Active in Reports: 05/17/2010

Number of Days to Update: 87

Source: Environmental Protection Agency

Telephone: 312-886-6186 Last EDR Contact: 04/05/2011

Next Scheduled EDR Contact: 07/18/2011 Data Release Frequency: Quarterly

RCRA-SQG: RCRA - Small Quantity Generators

RCRAInfo is EPA's comprehensive information system, providing access to data supporting the Resource Conservation and Recovery Act (RCRA) of 1976 and the Hazardous and Solid Waste Amendments (HSWA) of 1984. The database includes selective information on sites which generate, transport, store, treat and/or dispose of hazardous waste as defined by the Resource Conservation and Recovery Act (RCRA). Small quantity generators (SQGs) generate between 100 kg and 1,000 kg of hazardous waste per month.

Date of Government Version: 02/17/2010 Date Data Arrived at EDR: 02/19/2010 Date Made Active in Reports: 05/17/2010

Number of Days to Update: 87

Source: Environmental Protection Agency

Telephone: 312-886-6186 Last EDR Contact: 04/05/2011

Next Scheduled EDR Contact: 07/18/2011 Data Release Frequency: Quarterly

RCRA-CESQG: RCRA - Conditionally Exempt Small Quantity Generators

RCRAInfo is EPA's comprehensive information system, providing access to data supporting the Resource Conservation and Recovery Act (RCRA) of 1976 and the Hazardous and Solid Waste Amendments (HSWA) of 1984. The database includes selective information on sites which generate, transport, store, treat and/or dispose of hazardous waste as defined by the Resource Conservation and Recovery Act (RCRA). Conditionally exempt small quantity generators (CESQGs) generate less than 100 kg of hazardous waste, or less than 1 kg of acutely hazardous waste per month.

Date of Government Version: 02/17/2010 Date Data Arrived at EDR: 02/19/2010 Date Made Active in Reports: 05/17/2010

Number of Days to Update: 87

Source: Environmental Protection Agency

Telephone: 312-886-6186 Last EDR Contact: 04/05/2011

Next Scheduled EDR Contact: 07/18/2011 Data Release Frequency: Varies

Federal institutional controls / engineering controls registries

US ENG CONTROLS: Engineering Controls Sites List

A listing of sites with engineering controls in place. Engineering controls include various forms of caps, building foundations, liners, and treatment methods to create pathway elimination for regulated substances to enter environmental media or effect human health.

Date of Government Version: 01/05/2011 Date Data Arrived at EDR: 01/14/2011 Date Made Active in Reports: 01/28/2011

Number of Days to Update: 14

Source: Environmental Protection Agency

Telephone: 703-603-0695 Last EDR Contact: 03/14/2011

Next Scheduled EDR Contact: 06/27/2011 Data Release Frequency: Varies

US INST CONTROL: Sites with Institutional Controls

A listing of sites with institutional controls in place. Institutional controls include administrative measures, such as groundwater use restrictions, construction restrictions, property use restrictions, and post remediation care requirements intended to prevent exposure to contaminants remaining on site. Deed restrictions are generally required as part of the institutional controls.

Date of Government Version: 01/05/2011 Date Data Arrived at EDR: 01/14/2011 Date Made Active in Reports: 01/28/2011

Number of Days to Update: 14

Source: Environmental Protection Agency

Telephone: 703-603-0695 Last EDR Contact: 03/14/2011

Next Scheduled EDR Contact: 06/27/2011 Data Release Frequency: Varies

Federal ERNS list

ERNS: Emergency Response Notification System

Emergency Response Notification System. ERNS records and stores information on reported releases of oil and hazardous substances.

Date of Government Version: 12/31/2010 Date Data Arrived at EDR: 01/07/2011 Date Made Active in Reports: 03/21/2011

Number of Days to Update: 73

Source: National Response Center, United States Coast Guard

Telephone: 202-267-2180 Last EDR Contact: 04/05/2011

Next Scheduled EDR Contact: 07/18/2011 Data Release Frequency: Annually

State- and tribal - equivalent NPL

MN PLP: Permanent List of Priorities

The list identifies hazardous waste sites where investigation and cleanup are needed, cleanup is underway, or cleanup has been completed and long-term monitoring or maintenance continues.

Date of Government Version: 08/01/2009 Date Data Arrived at EDR: 12/16/2009 Date Made Active in Reports: 01/13/2010

Number of Days to Update: 28

Source: Pollution Control Agency Telephone: 651-296-6139 Last EDR Contact: 02/28/2011

Next Scheduled EDR Contact: 05/30/2011 Data Release Frequency: Annually

State- and tribal - equivalent CERCLIS

SHWS: Superfund Site Information Listing

The SRS database includes all sites that the State Superfund Program is dealing with or has dealt with. The Superfund Program identifies, investigates and determines appropriate cleanup plans for abandoned or uncontrolled hazardous waste sites where a release or potential release of a hazardous substance poses a risk to human health or the environment.

Date of Government Version: 01/03/2011 Date Data Arrived at EDR: 01/06/2011 Date Made Active in Reports: 02/02/2011

Number of Days to Update: 27

Source: Minnesota Pollution Control Agency

Telephone: 651-296-6300 Last EDR Contact: 03/18/2011

Next Scheduled EDR Contact: 06/27/2011 Data Release Frequency: Annually

State and tribal landfill and/or solid waste disposal site lists

SWF/LF: Permitted Solid Waste Disposal Facilities

Solid Waste Facilities/Landfill Sites. SWF/LF type records typically contain an inventory of solid waste disposal facilities or landfills in a particular state. Depending on the state, these may be active or inactive facilities or open dumps that failed to meet RCRA Subtitle D Section 4004 criteria for solid waste landfills or disposal sites.

Date of Government Version: 02/01/2011 Date Data Arrived at EDR: 02/15/2011 Date Made Active in Reports: 02/28/2011

Number of Days to Update: 13

Source: Minnesota Pollution Control Agency

Telephone: 651-296-7276 Last EDR Contact: 02/15/2011

Next Scheduled EDR Contact: 05/30/2011

Data Release Frequency: Varies

LCP: Closed Landfills Priority List

The Minnesota Legislature enacted a law to manage and clean up the state's closed Mixed Municipal Solid Waste Landfills. Under that law, the MPCA is required to create and periodically revise a priority list of qualified landfills, based on the relative health and environmental risks they present. The MPCA established the first such priority list in December, 1994.

Date of Government Version: 11/01/2009 Date Data Arrived at EDR: 01/08/2010 Date Made Active in Reports: 01/26/2010

Number of Days to Update: 18

Source: Minnesota Pollution Control Agency

Telephone: 651-296-9543

Source: Pollution Control Agency, GIS Section

Telephone: 651-296-7266 Last EDR Contact: 02/28/2011

Next Scheduled EDR Contact: 06/13/2011 Data Release Frequency: Annually

UNPERM LF: Unpermitted Facilities

These are facilities that have solid waste disposal yet are not permitted.

Date of Government Version: 02/01/2011 Date Data Arrived at EDR: 02/15/2011 Date Made Active in Reports: 02/28/2011

Number of Days to Update: 13

Source: Pollution Control Agency Telephone: 651-757-2665 Last EDR Contact: 02/15/2011

Next Scheduled EDR Contact: 05/30/2011 Data Release Frequency: Quarterly

State and tribal leaking storage tank lists

LUST: Leak Sites

Leaking Underground Storage Tank Incident Reports. LUST records contain an inventory of reported leaking underground storage tank incidents. Not all states maintain these records, and the information stored varies by state.

Date of Government Version: 11/01/2010 Date Data Arrived at EDR: 11/17/2010 Date Made Active in Reports: 11/30/2010

Number of Days to Update: 13

Source: Minnesota Pollution Control Agency

Telephone: 651-296-6300 Last EDR Contact: 03/23/2011

Next Scheduled EDR Contact: 05/30/2011 Data Release Frequency: Semi-Annually

LAST: Leaking Aboveground Storage Tanks

A listing of leaking aboveground storage tanks.

Date of Government Version: 11/01/2010 Date Data Arrived at EDR: 11/17/2010 Date Made Active in Reports: 11/30/2010

Number of Days to Update: 13

Source: Pollution Control Agency Telephone: 651-296-6300 Last EDR Contact: 03/23/2011

Next Scheduled EDR Contact: 05/30/2011 Data Release Frequency: Semi-Annually

INDIAN LUST R8: Leaking Underground Storage Tanks on Indian Land

LUSTs on Indian land in Colorado, Montana, North Dakota, South Dakota, Utah and Wyoming.

Date of Government Version: 02/04/2011 Date Data Arrived at EDR: 02/04/2011 Date Made Active in Reports: 03/21/2011

Number of Days to Update: 45

Source: EPA Region 8 Telephone: 303-312-6271 Last EDR Contact: 01/31/2011

Next Scheduled EDR Contact: 05/16/2011 Data Release Frequency: Quarterly

INDIAN LUST R7: Leaking Underground Storage Tanks on Indian Land LUSTs on Indian land in Iowa, Kansas, and Nebraska

Date of Government Version: 11/04/2009 Date Data Arrived at EDR: 05/04/2010 Date Made Active in Reports: 07/07/2010

Number of Days to Update: 64

Source: EPA Region 7 Telephone: 913-551-7003 Last EDR Contact: 05/04/2010

Next Scheduled EDR Contact: 05/16/2011 Data Release Frequency: Varies

INDIAN LUST R6: Leaking Underground Storage Tanks on Indian Land LUSTs on Indian land in New Mexico and Oklahoma.

Date of Government Version: 02/03/2011 Date Data Arrived at EDR: 02/04/2011 Date Made Active in Reports: 03/21/2011

Number of Days to Update: 45

Source: EPA Region 6 Telephone: 214-665-6597 Last EDR Contact: 01/31/2011

Next Scheduled EDR Contact: 05/16/2011 Data Release Frequency: Varies

INDIAN LUST R1: Leaking Underground Storage Tanks on Indian Land
A listing of leaking underground storage tank locations on Indian Land.

Date of Government Version: 09/01/2010 Date Data Arrived at EDR: 11/05/2010 Date Made Active in Reports: 01/28/2011

Number of Days to Update: 84

Source: EPA Region 1 Telephone: 617-918-1313 Last EDR Contact: 02/03/2011

Next Scheduled EDR Contact: 05/16/2011 Data Release Frequency: Varies

INDIAN LUST R10: Leaking Underground Storage Tanks on Indian Land LUSTs on Indian land in Alaska, Idaho, Oregon and Washington.

Date of Government Version: 02/03/2011 Date Data Arrived at EDR: 02/04/2011 Date Made Active in Reports: 03/21/2011

Number of Days to Update: 45

Source: EPA Region 10 Telephone: 206-553-2857 Last EDR Contact: 01/31/2011

Next Scheduled EDR Contact: 05/16/2011 Data Release Frequency: Quarterly

INDIAN LUST R9: Leaking Underground Storage Tanks on Indian Land LUSTs on Indian land in Arizona, California, New Mexico and Nevada

Date of Government Version: 01/31/2011 Date Data Arrived at EDR: 02/01/2011 Date Made Active in Reports: 03/21/2011

Number of Days to Update: 48

Source: Environmental Protection Agency

Telephone: 415-972-3372 Last EDR Contact: 01/31/2011

Next Scheduled EDR Contact: 05/16/2011 Data Release Frequency: Quarterly

INDIAN LUST R4: Leaking Underground Storage Tanks on Indian Land LUSTs on Indian land in Florida, Mississippi and North Carolina.

Date of Government Version: 08/27/2010 Date Data Arrived at EDR: 08/30/2010 Date Made Active in Reports: 10/04/2010

Number of Days to Update: 35

Source: EPA Region 4 Telephone: 404-562-8677 Last EDR Contact: 02/16/2011

Next Scheduled EDR Contact: 05/16/2011 Data Release Frequency: Semi-Annually

State and tribal registered storage tank lists

UST: Underground Storage Tank Database

Registered Underground Storage Tanks. UST's are regulated under Subtitle I of the Resource Conservation and Recovery Act (RCRA) and must be registered with the state department responsible for administering the UST program. Available information varies by state program.

Date of Government Version: 02/01/2011 Date Data Arrived at EDR: 02/15/2011 Date Made Active in Reports: 03/02/2011

Number of Days to Update: 15

Source: Minnesota Pollution Control Agency

Telephone: 651-649-5451 Last EDR Contact: 03/23/2011

Next Scheduled EDR Contact: 05/30/2011 Data Release Frequency: Varies

AST: Aboveground Storage Tanks

Registered Aboveground Storage Tanks.

Date of Government Version: 02/01/2011 Date Data Arrived at EDR: 02/15/2011 Date Made Active in Reports: 03/02/2011

Number of Days to Update: 15

Source: Minnesota Pollution Control Agency

Telephone: 651-296-0930 Last EDR Contact: 03/23/2011

Next Scheduled EDR Contact: 05/30/2011 Data Release Frequency: Semi-Annually

INDIAN UST R5: Underground Storage Tanks on Indian Land

The Indian Underground Storage Tank (UST) database provides information about underground storage tanks on Indian land in EPA Region 5 (Michigan, Minnesota and Wisconsin and Tribal Nations).

Date of Government Version: 02/11/2010 Date Data Arrived at EDR: 02/11/2010 Date Made Active in Reports: 04/12/2010

Number of Days to Update: 60

Source: EPA Region 5 Telephone: 312-886-6136 Last EDR Contact: 01/31/2011

Next Scheduled EDR Contact: 05/16/2011 Data Release Frequency: Varies

INDIAN UST R1: Underground Storage Tanks on Indian Land

The Indian Underground Storage Tank (UST) database provides information about underground storage tanks on Indian land in EPA Region 1 (Connecticut, Maine, Massachusetts, New Hampshire, Rhode Island, Vermont and ten Tribal Nations).

Date of Government Version: 09/01/2010 Date Data Arrived at EDR: 11/05/2010 Date Made Active in Reports: 01/28/2011

Number of Days to Update: 84

Source: EPA, Region 1 Telephone: 617-918-1313 Last EDR Contact: 02/03/2011

Next Scheduled EDR Contact: 05/16/2011 Data Release Frequency: Varies

INDIAN UST R10: Underground Storage Tanks on Indian Land

The Indian Underground Storage Tank (UST) database provides information about underground storage tanks on Indian land in EPA Region 10 (Alaska, Idaho, Oregon, Washington, and Tribal Nations).

Date of Government Version: 02/03/2011 Date Data Arrived at EDR: 02/04/2011 Date Made Active in Reports: 03/21/2011

Number of Days to Update: 45

Source: EPA Region 10 Telephone: 206-553-2857 Last EDR Contact: 01/31/2011

Next Scheduled EDR Contact: 05/16/2011 Data Release Frequency: Quarterly

INDIAN UST R7: Underground Storage Tanks on Indian Land

The Indian Underground Storage Tank (UST) database provides information about underground storage tanks on Indian land in EPA Region 7 (Iowa, Kansas, Missouri, Nebraska, and 9 Tribal Nations).

Date of Government Version: 11/01/2010 Date Data Arrived at EDR: 12/02/2010 Date Made Active in Reports: 01/28/2011

Number of Days to Update: 57

Source: EPA Region 7 Telephone: 913-551-7003 Last EDR Contact: 02/03/2011

Next Scheduled EDR Contact: 05/16/2011 Data Release Frequency: Varies

INDIAN UST R8: Underground Storage Tanks on Indian Land

The Indian Underground Storage Tank (UST) database provides information about underground storage tanks on Indian land in EPA Region 8 (Colorado, Montana, North Dakota, South Dakota, Utah, Wyoming and 27 Tribal Nations).

Date of Government Version: 02/04/2011 Date Data Arrived at EDR: 02/04/2011 Date Made Active in Reports: 03/21/2011

Number of Days to Update: 45

Source: EPA Region 8 Telephone: 303-312-6137 Last EDR Contact: 01/31/2011

Next Scheduled EDR Contact: 05/16/2011 Data Release Frequency: Quarterly

INDIAN UST R9: Underground Storage Tanks on Indian Land

The Indian Underground Storage Tank (UST) database provides information about underground storage tanks on Indian land in EPA Region 9 (Arizona, California, Hawaii, Nevada, the Pacific Islands, and Tribal Nations).

Date of Government Version: 01/31/2011 Date Data Arrived at EDR: 02/01/2011 Date Made Active in Reports: 03/21/2011

Number of Days to Update: 48

Source: EPA Region 9 Telephone: 415-972-3368 Last EDR Contact: 01/31/2011

Next Scheduled EDR Contact: 05/16/2011 Data Release Frequency: Quarterly

INDIAN UST R6: Underground Storage Tanks on Indian Land

The Indian Underground Storage Tank (UST) database provides information about underground storage tanks on Indian land in EPA Region 6 (Louisiana, Arkansas, Oklahoma, New Mexico, Texas and 65 Tribes).

Date of Government Version: 02/03/2011 Date Data Arrived at EDR: 02/04/2011 Date Made Active in Reports: 03/21/2011

Number of Days to Update: 45

Source: EPA Region 6 Telephone: 214-665-7591 Last EDR Contact: 01/31/2011

Next Scheduled EDR Contact: 05/16/2011 Data Release Frequency: Semi-Annually

INDIAN UST R4: Underground Storage Tanks on Indian Land

The Indian Underground Storage Tank (UST) database provides information about underground storage tanks on Indian land in EPA Region 4 (Alabama, Florida, Georgia, Kentucky, Mississippi, North Carolina, South Carolina, Tennessee and Tribal Nations)

Date of Government Version: 08/27/2010 Date Data Arrived at EDR: 08/30/2010 Date Made Active in Reports: 10/04/2010

Number of Days to Update: 35

Source: EPA Region 4 Telephone: 404-562-9424 Last EDR Contact: 02/16/2011

Next Scheduled EDR Contact: 05/16/2011 Data Release Frequency: Semi-Annually

FEMA UST: Underground Storage Tank Listing

A listing of all FEMA owned underground storage tanks.

Date of Government Version: 01/01/2010 Date Data Arrived at EDR: 02/16/2010 Date Made Active in Reports: 04/12/2010

Number of Days to Update: 55

Source: FEMA

Telephone: 202-646-5797 Last EDR Contact: 01/17/2011

Next Scheduled EDR Contact: 05/02/2011 Data Release Frequency: Varies

State and tribal institutional control / engineering control registries

INST CONTROL: Site Remediation Section Database Sites that have an Institutional Control event.

Date of Government Version: 01/03/2011 Date Data Arrived at EDR: 01/06/2011 Date Made Active in Reports: 02/02/2011

Number of Days to Update: 27

Source: Pollution Control Agency Telephone: 512-296-6300 Last EDR Contact: 03/18/2011

Next Scheduled EDR Contact: 06/27/2011 Data Release Frequency: Quarterly

State and tribal voluntary cleanup sites

INDIAN VCP R1: Voluntary Cleanup Priority Listing

A listing of voluntary cleanup priority sites located on Indian Land located in Region 1.

Date of Government Version: 09/01/2010 Date Data Arrived at EDR: 01/05/2011 Date Made Active in Reports: 03/21/2011

Number of Days to Update: 75

Source: EPA, Region 1 Telephone: 617-918-1102 Last EDR Contact: 04/05/2011

Next Scheduled EDR Contact: 07/18/2011 Data Release Frequency: Varies

INDIAN VCP R7: Voluntary Cleanup Priority Lisitng

A listing of voluntary cleanup priority sites located on Indian Land located in Region 7.

Date of Government Version: 03/20/2008 Date Data Arrived at EDR: 04/22/2008 Date Made Active in Reports: 05/19/2008

Number of Days to Update: 27

Source: EPA, Region 7 Telephone: 913-551-7365 Last EDR Contact: 04/20/2009

Next Scheduled EDR Contact: 07/20/2009 Data Release Frequency: Varies

VIC: Voluntary Investigation and Cleanup Program

Voluntary Investigation and Cleanup (VIC) Program List.

Date of Government Version: 01/03/2011 Date Data Arrived at EDR: 01/06/2011 Date Made Active in Reports: 02/02/2011

Number of Days to Update: 27

Source: Minnesota Pollution Control Agency

Telephone: 651-296-7291 Last EDR Contact: 03/18/2011

Next Scheduled EDR Contact: 06/27/2011 Data Release Frequency: Quarterly

State and tribal Brownfields sites

BROWNFIELDS: Petroleum Brownfields Program Sites

Purchasing, selling, or developing property can present a special set of obstacles if the property is contaminated with chemicals. The Petroleum Brownfields Program is one of several programs within the Minnesota Pollution Control Agency (MPCA) designed to help people address these obstacles. The purpose of the Petroleum Brownfields Program is to provide the technical assistance and liability assurance needed to expedite and facilitate the development, transfer, investigation and/or cleanup of property that is contaminated with petroleum.

Date of Government Version: 09/30/2009 Date Data Arrived at EDR: 03/17/2010 Date Made Active in Reports: 03/31/2010

Number of Days to Update: 14

Source: Pollution Control Agency Telephone: 651-296-7999 Last EDR Contact: 03/15/2011

Next Scheduled EDR Contact: 06/06/2011

Data Release Frequency: Varies

ADDITIONAL ENVIRONMENTAL RECORDS

Local Brownfield lists

US BROWNFIELDS: A Listing of Brownfields Sites

Included in the listing are brownfields properties addresses by Cooperative Agreement Recipients and brownfields properties addressed by Targeted Brownfields Assessments. Targeted Brownfields Assessments-EPA's Targeted Brownfields Assessments (TBA) program is designed to help states, tribes, and municipalities--especially those without EPA Brownfields Assessment Demonstration Pilots--minimize the uncertainties of contamination often associated with brownfields. Under the TBA program, EPA provides funding and/or technical assistance for environmental assessments at brownfields sites throughout the country. Targeted Brownfields Assessments supplement and work with other efforts under EPA's Brownfields Initiative to promote cleanup and redevelopment of brownfields. Cooperative Agreement Recipients-States, political subdivisions, territories, and Indian tribes become Brownfields Cleanup Revolving Loan Fund (BCRLF) cooperative agreement recipients when they enter into BCRLF cooperative agreements with the U.S. EPA selects BCRLF cooperative agreement recipients based on a proposal and application process. BCRLF cooperative agreement recipients must use EPA funds provided through BCRLF cooperative agreement for specified brownfields-related cleanup activities.

Date of Government Version: 12/29/2010 Date Data Arrived at EDR: 12/30/2010 Date Made Active in Reports: 03/21/2011

Number of Days to Update: 81

Source: Environmental Protection Agency

Telephone: 202-566-2777 Last EDR Contact: 03/29/2011

Next Scheduled EDR Contact: 07/11/2011 Data Release Frequency: Semi-Annually

Local Lists of Landfill / Solid Waste Disposal Sites

ODI: Open Dump Inventory

An open dump is defined as a disposal facility that does not comply with one or more of the Part 257 or Part 258 Subtitle D Criteria.

Date of Government Version: 06/30/1985 Date Data Arrived at EDR: 08/09/2004 Date Made Active in Reports: 09/17/2004

Number of Days to Update: 39

Source: Environmental Protection Agency

Telephone: 800-424-9346 Last EDR Contact: 06/09/2004 Next Scheduled EDR Contact: N/A

Data Release Frequency: No Update Planned

DEBRIS REGION 9: Torres Martinez Reservation Illegal Dump Site Locations

A listing of illegal dump sites location on the Torres Martinez Indian Reservation located in eastern Riverside County and northern Imperial County, California.

Date of Government Version: 01/12/2009 Date Data Arrived at EDR: 05/07/2009 Date Made Active in Reports: 09/21/2009

Number of Days to Update: 137

Source: EPA, Region 9 Telephone: 415-947-4219 Last EDR Contact: 03/28/2011

Next Scheduled EDR Contact: 07/11/2011 Data Release Frequency: No Update Planned

SWRCY: Recycling Facilities

A listing of companies that accept commercial quantities of recyclable materials.

Date of Government Version: 10/07/2010 Date Data Arrived at EDR: 02/17/2011 Date Made Active in Reports: 02/24/2011

Number of Days to Update: 7

Source: Pollution Control Agency Telephone: 651-296-6300 Last EDR Contact: 02/15/2011

Next Scheduled EDR Contact: 05/30/2011 Data Release Frequency: Varies

INDIAN ODI: Report on the Status of Open Dumps on Indian Lands

Location of open dumps on Indian land.

Date of Government Version: 12/31/1998 Date Data Arrived at EDR: 12/03/2007 Date Made Active in Reports: 01/24/2008

Number of Days to Update: 52

Source: Environmental Protection Agency

Telephone: 703-308-8245 Last EDR Contact: 02/08/2011

Next Scheduled EDR Contact: 05/23/2011 Data Release Frequency: Varies

Local Lists of Hazardous waste / Contaminated Sites

US CDL: Clandestine Drug Labs

A listing of clandestine drug lab locations. The U.S. Department of Justice ("the Department") provides this web site as a public service. It contains addresses of some locations where law enforcement agencies reported they found chemicals or other items that indicated the presence of either clandestine drug laboratories or dumpsites. In most cases, the source of the entries is not the Department, and the Department has not verified the entry and does not guarantee its accuracy. Members of the public must verify the accuracy of all entries by, for example, contacting local law enforcement and local health departments.

Date of Government Version: 12/03/2010 Date Data Arrived at EDR: 12/30/2010 Date Made Active in Reports: 02/16/2011

Number of Days to Update: 48

Source: Drug Enforcement Administration

Telephone: 202-307-1000 Last EDR Contact: 03/08/2011

Next Scheduled EDR Contact: 06/20/2011 Data Release Frequency: Quarterly

SRS: Site Remediation Section Database

The database contains site information for sites monitored by the Site Remediation Section.

Date of Government Version: 01/03/2011 Date Data Arrived at EDR: 01/06/2011 Date Made Active in Reports: 02/02/2011

Number of Days to Update: 27

Source: Pollution Control Agency Telephone: 651-282-5988 Last EDR Contact: 01/06/2011

Next Scheduled EDR Contact: 12/27/2010 Data Release Frequency: Quarterly

MN DEL PLP: Delisted Permanent List of Priorities

This generally means that either no more cleanup at a site is needed or that no state superfund funding is needed for long term monitoring activities.

Date of Government Version: 06/30/2010 Date Data Arrived at EDR: 08/27/2010 Date Made Active in Reports: 10/19/2010

Number of Days to Update: 53

Source: Pollution Control Agency Telephone: 651-296-6139 Last EDR Contact: 02/28/2011

Next Scheduled EDR Contact: 05/30/2011 Data Release Frequency: Annually

CDL: Clandestine Drug Labs

This data was passively gathered. That is, the DOH asks law enforcement and other agencies to notify them of Clandestine Drug Labs (CDLs). They do not require reporting of events. Therefore the data represents only a subset of all CDLs. This data has not been verified. The DOH has made no attempt to verify that reported CDLs actually occurred. They have no knowledge if the CDL was involved in cooking or just consisted of chemicals associated with Meth production. The reports they receive are that a suspected CDL was seized.

Date of Government Version: 01/11/2011 Date Data Arrived at EDR: 01/13/2011 Date Made Active in Reports: 02/02/2011

Number of Days to Update: 20

Source: Department of Health Telephone: 651-215-5800 Last EDR Contact: 01/10/2011

Next Scheduled EDR Contact: 04/25/2011 Data Release Frequency: Varies

US HIST CDL: National Clandestine Laboratory Register

A listing of clandestine drug lab locations. The U.S. Department of Justice ("the Department") provides this web site as a public service. It contains addresses of some locations where law enforcement agencies reported they found chemicals or other items that indicated the presence of either clandestine drug laboratories or dumpsites. In most cases, the source of the entries is not the Department, and the Department has not verified the entry and does not guarantee its accuracy. Members of the public must verify the accuracy of all entries by, for example, contacting local law enforcement and local health departments.

Date of Government Version: 09/01/2007 Date Data Arrived at EDR: 11/19/2008 Date Made Active in Reports: 03/30/2009

Number of Days to Update: 131

Source: Drug Enforcement Administration

Telephone: 202-307-1000 Last EDR Contact: 03/23/2009

Next Scheduled EDR Contact: 06/22/2009 Data Release Frequency: No Update Planned

Local Land Records

LIENS 2: CERCLA Lien Information

A Federal CERCLA ('Superfund') lien can exist by operation of law at any site or property at which EPA has spent Superfund monies. These monies are spent to investigate and address releases and threatened releases of contamination. CERCLIS provides information as to the identity of these sites and properties.

Date of Government Version: 11/09/2010 Date Data Arrived at EDR: 11/16/2010 Date Made Active in Reports: 02/16/2011

Number of Days to Update: 92

Source: Environmental Protection Agency

Telephone: 202-564-6023 Last EDR Contact: 01/31/2011

Next Scheduled EDR Contact: 05/16/2011 Data Release Frequency: Varies

LUCIS: Land Use Control Information System

LUCIS contains records of land use control information pertaining to the former Navy Base Realignment and Closure properties.

Date of Government Version: 12/09/2005 Date Data Arrived at EDR: 12/11/2006 Date Made Active in Reports: 01/11/2007

Number of Days to Update: 31

Source: Department of the Navy Telephone: 843-820-7326 Last EDR Contact: 02/22/2011

Next Scheduled EDR Contact: 06/06/2011 Data Release Frequency: Varies

LIENS: Environmental Liens

Sites included in the Site Remediation System Database that have Environmental Liens.

Date of Government Version: 07/06/2006 Date Data Arrived at EDR: 07/07/2006 Date Made Active in Reports: 08/14/2006

Number of Days to Update: 38

Source: Pollution Control Agency Telephone: 602-282-5988 Last EDR Contact: 03/18/2011

Next Scheduled EDR Contact: 06/27/2011 Data Release Frequency: Quarterly

Records of Emergency Release Reports

HMIRS: Hazardous Materials Information Reporting System

Hazardous Materials Incident Report System. HMIRS contains hazardous material spill incidents reported to DOT.

Date of Government Version: 12/31/2010 Date Data Arrived at EDR: 01/05/2011 Date Made Active in Reports: 02/25/2011

Number of Days to Update: 51

Source: U.S. Department of Transportation

Telephone: 202-366-4555 Last EDR Contact: 04/05/2011

Next Scheduled EDR Contact: 07/18/2011 Data Release Frequency: Annually

SPILLS: Spills Database

Spills reported to the Pollution Control Agency.

Date of Government Version: 11/01/2010 Date Data Arrived at EDR: 11/17/2010 Date Made Active in Reports: 11/30/2010

Number of Days to Update: 13

Source: Minnesota Pollution Control Agency

Telephone: 651-649-5451 Last EDR Contact: 03/23/2011

Next Scheduled EDR Contact: 05/30/2011 Data Release Frequency: Quarterly

AG SPILLS: Department of Agriculture Spills

This data is a list of pesticide/fertilizer incidents reported to have occurred in Minnesota.

Date of Government Version: 02/15/2011 Date Data Arrived at EDR: 02/16/2011 Date Made Active in Reports: 02/28/2011

Number of Days to Update: 12

Source: Department of Agriculture Telephone: 651-297-3997 Last EDR Contact: 02/14/2011

Next Scheduled EDR Contact: 05/30/2011 Data Release Frequency: Semi-Annually

Other Ascertainable Records

RCRA-NonGen: RCRA - Non Generators

RCRAInfo is EPA's comprehensive information system, providing access to data supporting the Resource Conservation and Recovery Act (RCRA) of 1976 and the Hazardous and Solid Waste Amendments (HSWA) of 1984. The database includes selective information on sites which generate, transport, store, treat and/or dispose of hazardous waste as defined by the Resource Conservation and Recovery Act (RCRA). Non-Generators do not presently generate hazardous waste.

Date of Government Version: 02/17/2010 Date Data Arrived at EDR: 02/19/2010 Date Made Active in Reports: 05/17/2010

Number of Days to Update: 87

Source: Environmental Protection Agency

Telephone: 312-886-6186 Last EDR Contact: 04/05/2011

Next Scheduled EDR Contact: 07/18/2011 Data Release Frequency: Varies

DOT OPS: Incident and Accident Data

Department of Transporation, Office of Pipeline Safety Incident and Accident data.

Date of Government Version: 10/13/2010 Date Data Arrived at EDR: 12/10/2010 Date Made Active in Reports: 02/25/2011

Number of Days to Update: 77

Source: Department of Transporation, Office of Pipeline Safety

Telephone: 202-366-4595 Last EDR Contact: 02/11/2011

Next Scheduled EDR Contact: 05/23/2011 Data Release Frequency: Varies

DOD: Department of Defense Sites

This data set consists of federally owned or administered lands, administered by the Department of Defense, that have any area equal to or greater than 640 acres of the United States, Puerto Rico, and the U.S. Virgin Islands.

Date of Government Version: 12/31/2005 Date Data Arrived at EDR: 11/10/2006 Date Made Active in Reports: 01/11/2007

Number of Days to Update: 62

Source: USGS Telephone: 703-692-8801 Last EDR Contact: 01/21/2011

Next Scheduled EDR Contact: 05/02/2011 Data Release Frequency: Semi-Annually

FUDS: Formerly Used Defense Sites

The listing includes locations of Formerly Used Defense Sites properties where the US Army Corps of Engineers is actively working or will take necessary cleanup actions.

Date of Government Version: 12/31/2009 Date Data Arrived at EDR: 08/12/2010 Date Made Active in Reports: 12/02/2010

Number of Days to Update: 112

Source: U.S. Army Corps of Engineers

Telephone: 202-528-4285 Last EDR Contact: 03/15/2011

Next Scheduled EDR Contact: 06/27/2011 Data Release Frequency: Varies

CONSENT: Superfund (CERCLA) Consent Decrees

Major legal settlements that establish responsibility and standards for cleanup at NPL (Superfund) sites. Released periodically by United States District Courts after settlement by parties to litigation matters.

Date of Government Version: 10/01/2010 Date Data Arrived at EDR: 10/29/2010 Date Made Active in Reports: 01/28/2011

Number of Days to Update: 91

Source: Department of Justice, Consent Decree Library

Telephone: Varies

Last EDR Contact: 04/04/2011

Next Scheduled EDR Contact: 07/18/2011 Data Release Frequency: Varies

ROD: Records Of Decision

Record of Decision. ROD documents mandate a permanent remedy at an NPL (Superfund) site containing technical and health information to aid in the cleanup.

Date of Government Version: 02/25/2011 Date Data Arrived at EDR: 03/16/2011 Date Made Active in Reports: 03/21/2011

Number of Days to Update: 5

Source: EPA

Telephone: 703-416-0223 Last EDR Contact: 03/16/2011

Next Scheduled EDR Contact: 06/27/2011 Data Release Frequency: Annually

UMTRA: Uranium Mill Tailings Sites

Uranium ore was mined by private companies for federal government use in national defense programs. When the mills shut down, large piles of the sand-like material (mill tailings) remain after uranium has been extracted from the ore. Levels of human exposure to radioactive materials from the piles are low; however, in some cases tailings were used as construction materials before the potential health hazards of the tailings were recognized.

Date of Government Version: 09/14/2010
Date Data Arrived at EDR: 10/21/2010
Date Made Active in Reports: 01/28/2011

Number of Days to Update: 99

Source: Department of Energy Telephone: 505-845-0011 Last EDR Contact: 03/04/2011

Next Scheduled EDR Contact: 06/13/2011 Data Release Frequency: Varies

MINES: Mines Master Index File

Contains all mine identification numbers issued for mines active or opened since 1971. The data also includes violation information.

Date of Government Version: 08/04/2010 Date Data Arrived at EDR: 09/09/2010 Date Made Active in Reports: 12/02/2010

Number of Days to Update: 84

Source: Department of Labor, Mine Safety and Health Administration

Telephone: 303-231-5959 Last EDR Contact: 03/09/2011

Next Scheduled EDR Contact: 06/20/2011 Data Release Frequency: Semi-Annually

TRIS: Toxic Chemical Release Inventory System

Toxic Release Inventory System. TRIS identifies facilities which release toxic chemicals to the air, water and land in reportable quantities under SARA Title III Section 313.

Date of Government Version: 12/31/2009 Date Data Arrived at EDR: 12/17/2010 Date Made Active in Reports: 03/21/2011

Number of Days to Update: 94

Source: EPA

Telephone: 202-566-0250 Last EDR Contact: 03/01/2011

Next Scheduled EDR Contact: 06/13/2011 Data Release Frequency: Annually

TSCA: Toxic Substances Control Act

Toxic Substances Control Act. TSCA identifies manufacturers and importers of chemical substances included on the TSCA Chemical Substance Inventory list. It includes data on the production volume of these substances by plant site

Date of Government Version: 12/31/2006 Date Data Arrived at EDR: 09/29/2010 Date Made Active in Reports: 12/02/2010

Number of Days to Update: 64

Source: EPA

Telephone: 202-260-5521 Last EDR Contact: 03/29/2011

Next Scheduled EDR Contact: 07/11/2011 Data Release Frequency: Every 4 Years

FTTS: FIFRA/ TSCA Tracking System - FIFRA (Federal Insecticide, Fungicide, & Rodenticide Act)/TSCA (Toxic Substances Control Act) FTTS tracks administrative cases and pesticide enforcement actions and compliance activities related to FIFRA,

TSCA and EPCRA (Emergency Planning and Community Right-to-Know Act). To maintain currency, EDR contacts the Agency on a quarterly basis.

Date of Government Version: 04/09/2009 Date Data Arrived at EDR: 04/16/2009 Date Made Active in Reports: 05/11/2009

Number of Days to Update: 25

Source: EPA/Office of Prevention, Pesticides and Toxic Substances

Telephone: 202-566-1667 Last EDR Contact: 02/28/2011

Next Scheduled EDR Contact: 06/13/2011 Data Release Frequency: Quarterly

FTTS INSP: FIFRA/ TSCA Tracking System - FIFRA (Federal Insecticide, Fungicide, & Rodenticide Act)/TSCA (Toxic Substances Control Act)
A listing of FIFRA/TSCA Tracking System (FTTS) inspections and enforcements.

Date of Government Version: 04/09/2009 Date Data Arrived at EDR: 04/16/2009 Date Made Active in Reports: 05/11/2009

Number of Days to Update: 25

Source: EPA Telephone: 202-566-1667 Last EDR Contact: 02/28/2011

Next Scheduled EDR Contact: 06/13/2011 Data Release Frequency: Quarterly

HIST FTTS: FIFRA/TSCA Tracking System Administrative Case Listing

A complete administrative case listing from the FIFRA/TSCA Tracking System (FTTS) for all ten EPA regions. The information was obtained from the National Compliance Database (NCDB). NCDB supports the implementation of FIFRA (Federal Insecticide, Fungicide, and Rodenticide Act) and TSCA (Toxic Substances Control Act). Some EPA regions are now closing out records. Because of that, and the fact that some EPA regions are not providing EPA Headquarters with updated records, it was decided to create a HIST FTTS database. It included records that may not be included in the newer FTTS database updates. This database is no longer updated.

Date of Government Version: 10/19/2006 Date Data Arrived at EDR: 03/01/2007 Date Made Active in Reports: 04/10/2007

Number of Days to Update: 40

Source: Environmental Protection Agency

Telephone: 202-564-2501 Last EDR Contact: 12/17/2007

Next Scheduled EDR Contact: 03/17/2008 Data Release Frequency: No Update Planned

HIST FTTS INSP: FIFRA/TSCA Tracking System Inspection & Enforcement Case Listing

A complete inspection and enforcement case listing from the FIFRA/TSCA Tracking System (FTTS) for all ten EPA regions. The information was obtained from the National Compliance Database (NCDB). NCDB supports the implementation of FIFRA (Federal Insecticide, Fungicide, and Rodenticide Act) and TSCA (Toxic Substances Control Act). Some EPA regions are now closing out records. Because of that, and the fact that some EPA regions are not providing EPA Headquarters with updated records, it was decided to create a HIST FTTS database. It included records that may not be included in the newer FTTS database updates. This database is no longer updated.

Date of Government Version: 10/19/2006 Date Data Arrived at EDR: 03/01/2007 Date Made Active in Reports: 04/10/2007

Number of Days to Update: 40

Source: Environmental Protection Agency

Telephone: 202-564-2501 Last EDR Contact: 12/17/2008

Next Scheduled EDR Contact: 03/17/2008 Data Release Frequency: No Update Planned

SSTS: Section 7 Tracking Systems

Section 7 of the Federal Insecticide, Fungicide and Rodenticide Act, as amended (92 Stat. 829) requires all registered pesticide-producing establishments to submit a report to the Environmental Protection Agency by March 1st each year. Each establishment must report the types and amounts of pesticides, active ingredients and devices being produced, and those having been produced and sold or distributed in the past year.

Date of Government Version: 12/31/2009 Date Data Arrived at EDR: 12/10/2010 Date Made Active in Reports: 02/25/2011

Number of Days to Update: 77

Source: EPA

Telephone: 202-564-4203 Last EDR Contact: 01/31/2011

Next Scheduled EDR Contact: 05/16/2011 Data Release Frequency: Annually

ICIS: Integrated Compliance Information System

The Integrated Compliance Information System (ICIS) supports the information needs of the national enforcement and compliance program as well as the unique needs of the National Pollutant Discharge Elimination System (NPDES) program.

Date of Government Version: 01/07/2011 Date Data Arrived at EDR: 01/21/2011 Date Made Active in Reports: 03/21/2011

Number of Days to Update: 59

Source: Environmental Protection Agency

Telephone: 202-564-5088 Last EDR Contact: 03/28/2011

Next Scheduled EDR Contact: 07/11/2011 Data Release Frequency: Quarterly

PADS: PCB Activity Database System

PCB Activity Database. PADS Identifies generators, transporters, commercial storers and/or brokers and disposers of PCB's who are required to notify the EPA of such activities.

Date of Government Version: 11/01/2010 Date Data Arrived at EDR: 11/10/2010 Date Made Active in Reports: 02/16/2011

Number of Days to Update: 98

Source: EPA

Telephone: 202-566-0500 Last EDR Contact: 01/21/2011

Next Scheduled EDR Contact: 05/02/2011 Data Release Frequency: Annually

MLTS: Material Licensing Tracking System

MLTS is maintained by the Nuclear Regulatory Commission and contains a list of approximately 8,100 sites which possess or use radioactive materials and which are subject to NRC licensing requirements. To maintain currency, EDR contacts the Agency on a quarterly basis.

Date of Government Version: 03/18/2010 Date Data Arrived at EDR: 04/06/2010 Date Made Active in Reports: 05/27/2010

Number of Days to Update: 51

Source: Nuclear Regulatory Commission

Telephone: 301-415-7169 Last EDR Contact: 03/14/2011

Next Scheduled EDR Contact: 06/27/2011 Data Release Frequency: Quarterly

RADINFO: Radiation Information Database

The Radiation Information Database (RADINFO) contains information about facilities that are regulated by U.S. Environmental Protection Agency (EPA) regulations for radiation and radioactivity.

Date of Government Version: 01/11/2011 Date Data Arrived at EDR: 01/13/2011 Date Made Active in Reports: 02/16/2011

Number of Days to Update: 34

Source: Environmental Protection Agency

Telephone: 202-343-9775 Last EDR Contact: 01/13/2011

Next Scheduled EDR Contact: 04/25/2011 Data Release Frequency: Quarterly

FINDS: Facility Index System/Facility Registry System

Facility Index System. FINDS contains both facility information and 'pointers' to other sources that contain more detail. EDR includes the following FINDS databases in this report: PCS (Permit Compliance System), AIRS (Aerometric Information Retrieval System), DOCKET (Enforcement Docket used to manage and track information on civil judicial enforcement cases for all environmental statutes), FURS (Federal Underground Injection Control), C-DOCKET (Criminal Docket System used to track criminal enforcement actions for all environmental statutes), FFIS (Federal Facilities Information System), STATE (State Environmental Laws and Statutes), and PADS (PCB Activity Data System).

Date of Government Version: 04/14/2010 Date Data Arrived at EDR: 04/16/2010 Date Made Active in Reports: 05/27/2010

Number of Days to Update: 41

Source: EPA

Telephone: (312) 353-2000 Last EDR Contact: 03/14/2011

Next Scheduled EDR Contact: 06/27/2011 Data Release Frequency: Quarterly

RAATS: RCRA Administrative Action Tracking System

RCRA Administration Action Tracking System. RAATS contains records based on enforcement actions issued under RCRA pertaining to major violators and includes administrative and civil actions brought by the EPA. For administration actions after September 30, 1995, data entry in the RAATS database was discontinued. EPA will retain a copy of the database for historical records. It was necessary to terminate RAATS because a decrease in agency resources made it impossible to continue to update the information contained in the database.

Date of Government Version: 04/17/1995 Date Data Arrived at EDR: 07/03/1995 Date Made Active in Reports: 08/07/1995

Number of Days to Update: 35

Source: EPA

Telephone: 202-564-4104 Last EDR Contact: 06/02/2008

Next Scheduled EDR Contact: 09/01/2008 Data Release Frequency: No Update Planned

BRS: Biennial Reporting System

The Biennial Reporting System is a national system administered by the EPA that collects data on the generation and management of hazardous waste. BRS captures detailed data from two groups: Large Quantity Generators (LQG) and Treatment, Storage, and Disposal Facilities.

Date of Government Version: 12/31/2007 Date Data Arrived at EDR: 02/25/2010 Date Made Active in Reports: 05/12/2010

Number of Days to Update: 76

Source: EPA/NTIS Telephone: 800-424-9346 Last EDR Contact: 03/01/2011

Next Scheduled EDR Contact: 06/13/2011 Data Release Frequency: Biennially

LS: List of Sites

The List of Sites includes: Comprehensive Environmental Response, Compensation, and Liability Information System (CERCLIS), No Further Remedial Action Planned (NFRAP), National Priorities List (NPL), Permanent List of Priorities (PLP), sites delisted from the Permanent List of Priorities (DPLP), Hazardous Waste Permit Unit Project Facilities (HW PERM), List of Permitted Solid Waste Facilities (SW PERM), 1980 Metropolitan Area Waste Disposal Site Inventory (METRO), 1980 Statewide Outstate Dump Inventory (ODI), Voluntary and Investigation Program (VIC), and Closed Landfill Sites Undergoing Cleanup (LCP).

Date of Government Version: 04/22/2009 Date Data Arrived at EDR: 07/14/2009 Date Made Active in Reports: 07/24/2009

Number of Days to Update: 10

Source: Minnesota Pollution Control Agency

Telephone: 651-297-2731

Source: Pollution Control Agency, GIS Section

Telephone: 651-297-2731 Last EDR Contact: 03/28/2011

Next Scheduled EDR Contact: 07/11/2011 Data Release Frequency: Semi-Annually

BULK: Bulk Facilities Database

Facilities that use bulk pesticides and fertilizers

Date of Government Version: 09/14/2010 Date Data Arrived at EDR: 09/16/2010 Date Made Active in Reports: 10/19/2010

Number of Days to Update: 33

Source: Department of Agriculture Telephone: 651-297-3997 Last EDR Contact: 03/01/2011

Next Scheduled EDR Contact: 05/30/2011 Data Release Frequency: Semi-Annually

MANIFEST: Hazardous Waste Manifest Data Hazardous waste manifest data.

Date of Government Version: 12/31/2009 Date Data Arrived at EDR: 07/22/2010 Date Made Active in Reports: 08/17/2010

Number of Days to Update: 26

Source: Pollution Control Agency Telephone: 651-296-7258 Last EDR Contact: 03/21/2011

Next Scheduled EDR Contact: 07/04/2011 Data Release Frequency: Annually

DRYCLEANERS: Registered Drycleaning Facilities

A listing of coin-operated laundries and drycleaning; drycleaning plants, except rug cleaning; and industrial launderers.

Date of Government Version: 03/21/2011 Date Data Arrived at EDR: 03/22/2011 Date Made Active in Reports: 04/07/2011

Number of Days to Update: 16

Source: Pollution Control Agency Telephone: 651-296-6300 Last EDR Contact: 03/21/2011

Next Scheduled EDR Contact: 07/04/2011 Data Release Frequency: Varies

ENFORCEMENT: Generators Associated with Enforcement Logs

Regulatory Compliance, Hazardous Waste Enforcement Log and Hazardous Waste Permit Unit Project Identification List.

Date of Government Version: 12/20/2010
Date Data Arrived at EDR: 01/14/2011
Date Made Active in Reports: 02/02/2011

Number of Days to Update: 19

Source: Minnesota Pollution Control Agency

Telephone: 651-297-8332 Last EDR Contact: 03/21/2011

Next Scheduled EDR Contact: 07/04/2011 Data Release Frequency: Quarterly

MN HWS PERMIT: Active TSD Facilities Active TSD Facilities.

Date of Government Version: 09/21/2010 Date Data Arrived at EDR: 09/24/2010 Date Made Active in Reports: 10/19/2010

Number of Days to Update: 25

Source: Minnesota Pollution Control Agency

Telephone: 651-297-8470 Last EDR Contact: 03/21/2011

Next Scheduled EDR Contact: 07/04/2011 Data Release Frequency: Annually

AIRS: Permit Contact List

A listing of permitted AIRS facilities.

Date of Government Version: 03/15/2011 Date Data Arrived at EDR: 03/16/2011 Date Made Active in Reports: 04/07/2011

Number of Days to Update: 22

Source: Pollution Control Agency Telephone: 651-296-7351 Last EDR Contact: 02/28/2011

Next Scheduled EDR Contact: 05/30/2011 Data Release Frequency: Varies

TIER 2: Tier 2 Facility Listing

A listing of facilities which store or manufacture hazardous materials that submit a chemical inventory report.

Date of Government Version: 12/31/2009 Date Data Arrived at EDR: 11/16/2010 Date Made Active in Reports: 11/30/2010

Number of Days to Update: 14

Source: Department of Public Safety

Telephone: 651-296-2233 Last EDR Contact: 02/14/2011

Next Scheduled EDR Contact: 05/30/2011 Data Release Frequency: Varies

INDIAN RESERV: Indian Reservations

This map layer portrays Indian administered lands of the United States that have any area equal to or greater

than 640 acres.

Date of Government Version: 12/31/2005 Date Data Arrived at EDR: 12/08/2006 Date Made Active in Reports: 01/11/2007

Number of Days to Update: 34

Source: USGS

Telephone: 202-208-3710 Last EDR Contact: 01/21/2011

Next Scheduled EDR Contact: 05/02/2011 Data Release Frequency: Semi-Annually

SCRD DRYCLEANERS: State Coalition for Remediation of Drycleaners Listing

The State Coalition for Remediation of Drycleaners was established in 1998, with support from the U.S. EPA Office of Superfund Remediation and Technology Innovation. It is comprised of representatives of states with established drycleaner remediation programs. Currently the member states are Alabama, Connecticut, Florida, Illinois, Kansas, Minnesota, Missouri, North Carolina, Oregon, South Carolina, Tennessee, Texas, and Wisconsin.

Date of Government Version: 08/31/2010 Date Data Arrived at EDR: 09/01/2010 Date Made Active in Reports: 12/02/2010

Number of Days to Update: 92

Source: Environmental Protection Agency

Telephone: 615-532-8599 Last EDR Contact: 02/22/2011

Next Scheduled EDR Contact: 05/09/2011 Data Release Frequency: Varies

WIMN: What's In My Neighborhood

Since 2003, the PCAa??s "Whata??s in My Neighborhood?" database provides information about air quality, hazardous waste, remediation, solid waste, tanks and leaks, and water quality around Minnesota.

Date of Government Version: 01/17/2011 Date Data Arrived at EDR: 01/18/2011 Date Made Active in Reports: 02/24/2011

Number of Days to Update: 37

Source: Pollution Control Agency Telephone: 651-757-2593 Last EDR Contact: 01/18/2011

Next Scheduled EDR Contact: 05/02/2011 Data Release Frequency: Varies

COAL ASH DOE: Sleam-Electric Plan Operation Data

A listing of power plants that store ash in surface ponds.

Date of Government Version: 12/31/2005 Date Data Arrived at EDR: 08/07/2009 Date Made Active in Reports: 10/22/2009

Number of Days to Update: 76

Source: Department of Energy Telephone: 202-586-8719 Last EDR Contact: 01/18/2011

Next Scheduled EDR Contact: 05/02/2011 Data Release Frequency: Varies

MDA LIS: Licensing Information System Database Listing

Information provided lists all individuals or companies who hold licenses, certificates and/or permits required by state law and regulated by the Department. Additionally, the LIS lists all companies who must register products with the Department before being used or sold in commercial channels within our state.

Date of Government Version: 09/14/2010 Date Data Arrived at EDR: 09/16/2010 Date Made Active in Reports: 10/19/2010

Number of Days to Update: 33

Source: Department of Agriculture Telephone: 651-201-6000 Last EDR Contact: 03/01/2011

Next Scheduled EDR Contact: 05/30/2011 Data Release Frequency: Varies

COAL ASH: Coal Ash Disposal Site Listing
A listing of coal ash disposal site locations.

Date of Government Version: 11/16/2010 Date Data Arrived at EDR: 11/19/2010 Date Made Active in Reports: 11/30/2010

Number of Days to Update: 11

Source: Pollution Control Agency Telephone: 651-757-2740 Last EDR Contact: 02/28/2011

Next Scheduled EDR Contact: 05/30/2011 Data Release Frequency: Varies

COAL ASH EPA: Coal Combustion Residues Surface Impoundments List

A listing of coal combustion residues surface impoundments with high hazard potential ratings.

Date of Government Version: 08/17/2010 Date Data Arrived at EDR: 01/03/2011 Date Made Active in Reports: 03/21/2011

Number of Days to Update: 77

Source: Environmental Protection Agency

Telephone: N/A

Last EDR Contact: 03/18/2011

Next Scheduled EDR Contact: 06/27/2011 Data Release Frequency: Varies

FEDLAND: Federal and Indian Lands

Federally and Indian administrated lands of the United States. Lands included are administrated by: Army Corps of Engineers, Bureau of Reclamation, National Wild and Scenic River, National Wildlife Refuge, Public Domain Land, Wilderness, Wilderness Study Area, Wildlife Management Area, Bureau of Indian Affairs, Bureau of Land Management, Department of Justice, Forest Service, Fish and Wildlife Service, National Park Service.

Date of Government Version: 12/31/2005 Date Data Arrived at EDR: 02/06/2006 Date Made Active in Reports: 01/11/2007

Number of Days to Update: 339

Source: U.S. Geological Survey Telephone: 888-275-8747 Last EDR Contact: 01/21/2011

Next Scheduled EDR Contact: 05/02/2011

Data Release Frequency: N/A

AGVIC: Agricultural Voluntary Investigation & Cleanup Listing

A listing of agricultural voluntary investigation & cleanup site locations.

Date of Government Version: 02/15/2011 Date Data Arrived at EDR: 02/16/2011 Date Made Active in Reports: 02/28/2011

Number of Days to Update: 12

Source: Department of Agriculture Telephone: 651-201-6400 Last EDR Contact: 02/14/2011

Next Scheduled EDR Contact: 05/30/2011 Data Release Frequency: Quarterly

PCB TRANSFORMER: PCB Transformer Registration Database

The database of PCB transformer registrations that includes all PCB registration submittals.

Date of Government Version: 01/01/2008 Date Data Arrived at EDR: 02/18/2009 Date Made Active in Reports: 05/29/2009

Number of Days to Update: 100

Source: Environmental Protection Agency Telephone: 202-566-0517

Last EDR Contact: 02/04/2011

Next Scheduled EDR Contact: 05/16/2011 Data Release Frequency: Varies

EDR PROPRIETARY RECORDS

EDR Proprietary Records

Manufactured Gas Plants: EDR Proprietary Manufactured Gas Plants

The EDR Proprietary Manufactured Gas Plant Database includes records of coal gas plants (manufactured gas plants) compiled by EDR's researchers. Manufactured gas sites were used in the United States from the 1800's to 1950's to produce a gas that could be distributed and used as fuel. These plants used whale oil, rosin, coal, or a mixture of coal, oil, and water that also produced a significant amount of waste. Many of the byproducts of the gas production, such as coal tar (oily waste containing volatile and non-volatile chemicals), sludges, oils and other compounds are potentially hazardous to human health and the environment. The byproduct from this process was frequently disposed of directly at the plant site and can remain or spread slowly, serving as a continuous source of soil and groundwater contamination.

Date of Government Version: N/A
Date Data Arrived at EDR: N/A
Date Made Active in Reports: N/A
Number of Days to Update: N/A

Source: EDR, Inc. Telephone: N/A Last EDR Contact: N/A

Next Scheduled EDR Contact: N/A

Data Release Frequency: No Update Planned

OTHER DATABASE(S)

Depending on the geographic area covered by this report, the data provided in these specialty databases may or may not be complete. For example, the existence of wetlands information data in a specific report does not mean that all wetlands in the area covered by the report are included. Moreover, the absence of any reported wetlands information does not necessarily mean that wetlands do not exist in the area covered by the report.

CT MANIFEST: Hazardous Waste Manifest Data

Facility and manifest data. Manifest is a document that lists and tracks hazardous waste from the generator through transporters to a tsd facility.

Date of Government Version: 12/31/2007 Date Data Arrived at EDR: 08/26/2009 Date Made Active in Reports: 09/11/2009

Number of Days to Update: 16

Source: Department of Environmental Protection

Telephone: 860-424-3375 Last EDR Contact: 02/25/2011

Next Scheduled EDR Contact: 06/06/2011 Data Release Frequency: Annually

NJ MANIFEST: Manifest Information

Hazardous waste manifest information.

Date of Government Version: 12/31/2009 Date Data Arrived at EDR: 07/22/2010 Date Made Active in Reports: 08/26/2010

Number of Days to Update: 35

Source: Department of Environmental Protection

Telephone: N/A

Last EDR Contact: 01/21/2011

Next Scheduled EDR Contact: 05/02/2011 Data Release Frequency: Annually

NY MANIFEST: Facility and Manifest Data

Manifest is a document that lists and tracks hazardous waste from the generator through transporters to a TSD facility.

Date of Government Version: 12/31/2010 Date Data Arrived at EDR: 02/09/2011 Date Made Active in Reports: 03/04/2011

Number of Days to Update: 23

Source: Department of Environmental Conservation

Telephone: 518-402-8651 Last EDR Contact: 02/09/2011

Next Scheduled EDR Contact: 05/23/2011 Data Release Frequency: Annually

PA MANIFEST: Manifest Information
Hazardous waste manifest information.

Date of Government Version: 12/31/2008 Date Data Arrived at EDR: 12/01/2009 Date Made Active in Reports: 12/14/2009

Number of Days to Update: 13

Source: Department of Environmental Protection

Telephone: 717-783-8990 Last EDR Contact: 04/04/2011

Next Scheduled EDR Contact: 07/06/2011 Data Release Frequency: Annually

RI MANIFEST: Manifest information Hazardous waste manifest information

> Date of Government Version: 12/31/2009 Date Data Arrived at EDR: 07/19/2010 Date Made Active in Reports: 08/26/2010

Number of Days to Update: 38

Source: Department of Environmental Management

Telephone: 401-222-2797 Last EDR Contact: 02/28/2011

Next Scheduled EDR Contact: 06/13/2011 Data Release Frequency: Annually

WI MANIFEST: Manifest Information

Hazardous waste manifest information.

Date of Government Version: 12/31/2009 Date Data Arrived at EDR: 07/06/2010 Date Made Active in Reports: 07/26/2010

Number of Days to Update: 20

Source: Department of Natural Resources

Telephone: N/A

Last EDR Contact: 03/21/2011

Next Scheduled EDR Contact: 07/04/2011 Data Release Frequency: Annually

Oil/Gas Pipelines: This data was obtained by EDR from the USGS in 1994. It is referred to by USGS as GeoData Digital Line Graphs from 1:100,000-Scale Maps. It was extracted from the transportation category including some oil, but primarily gas pipelines.

Electric Power Transmission Line Data Source: Rextag Strategies Corp. Telephone: (281) 769-2247

U.S. Electric Transmission and Power Plants Systems Digital GIS Data

Sensitive Receptors: There are individuals deemed sensitive receptors due to their fragile immune systems and special sensitivity to environmental discharges. These sensitive receptors typically include the elderly, the sick, and children. While the location of all sensitive receptors cannot be determined, EDR indicates those buildings and facilities - schools, daycares, hospitals, medical centers, and nursing homes - where individuals who are sensitive receptors are likely to be located.

AHA Hospitals:

Source: American Hospital Association, Inc.

Telephone: 312-280-5991

The database includes a listing of hospitals based on the American Hospital Association's annual survey of hospitals.

Medical Centers: Provider of Services Listing

Source: Centers for Medicare & Medicaid Services

Telephone: 410-786-3000

A listing of hospitals with Medicare provider number, produced by Centers of Medicare & Medicaid Services,

a federal agency within the U.S. Department of Health and Human Services.

Nursing Homes

Source: National Institutes of Health

Telephone: 301-594-6248

Information on Medicare and Medicaid certified nursing homes in the United States.

Public Schools

Source: National Center for Education Statistics

Telephone: 202-502-7300

The National Center for Education Statistics' primary database on elementary

and secondary public education in the United States. It is a comprehensive, annual, national statistical database of all public elementary and secondary schools and school districts, which contains data that are

comparable across all states.

Private Schools

Source: National Center for Education Statistics

Telephone: 202-502-7300

The National Center for Education Statistics' primary database on private school locations in the United States.

Daycare Centers: Child Care Centers Source: Department of Human Services

Telephone: 651-296-3971

Flood Zone Data: This data, available in select counties across the country, was obtained by EDR in 2003 & 2009 from the Federal Emergency Management Agency (FEMA). Data depicts 100-year and 500-year flood zones as defined by FEMA.

NWI: National Wetlands Inventory. This data, available in select counties across the country, was obtained by EDR in 2002 and 2005 from the U.S. Fish and Wildlife Service.

STREET AND ADDRESS INFORMATION

© 2010 Tele Atlas North America, Inc. All rights reserved. This material is proprietary and the subject of copyright protection and other intellectual property rights owned by or licensed to Tele Atlas North America, Inc. The use of this material is subject to the terms of a license agreement. You will be held liable for any unauthorized copying or disclosure of this material.

GEOCHECK®-PHYSICAL SETTING SOURCE ADDENDUM

TARGET PROPERTY ADDRESS

HUNTING CLUB LAND T66 R17 SEC 17 ORR, MN 55771

TARGET PROPERTY COORDINATES

Latitude (North): 48.20230 - 48° 12' 8.3" Longitude (West): 92.5567 - 92° 33' 24.1"

Universal Tranverse Mercator: Zone 15 UTM X (Meters): 532939.7 UTM Y (Meters): 5338661.5

Elevation: 1218 ft. above sea level

USGS TOPOGRAPHIC MAP

Target Property Map: 48092-B5 KABUSTASA LAKE, MN

Most Recent Revision: 1986

EDR's GeoCheck Physical Setting Source Addendum is provided to assist the environmental professional in forming an opinion about the impact of potential contaminant migration.

Assessment of the impact of contaminant migration generally has two principle investigative components:

- 1. Groundwater flow direction, and
- 2. Groundwater flow velocity.

Groundwater flow direction may be impacted by surface topography, hydrology, hydrogeology, characteristics of the soil, and nearby wells. Groundwater flow velocity is generally impacted by the nature of the geologic strata.

GROUNDWATER FLOW DIRECTION INFORMATION

Groundwater flow direction for a particular site is best determined by a qualified environmental professional using site-specific well data. If such data is not reasonably ascertainable, it may be necessary to rely on other sources of information, such as surface topographic information, hydrologic information, hydrogeologic data collected on nearby properties, and regional groundwater flow information (from deep aquifers).

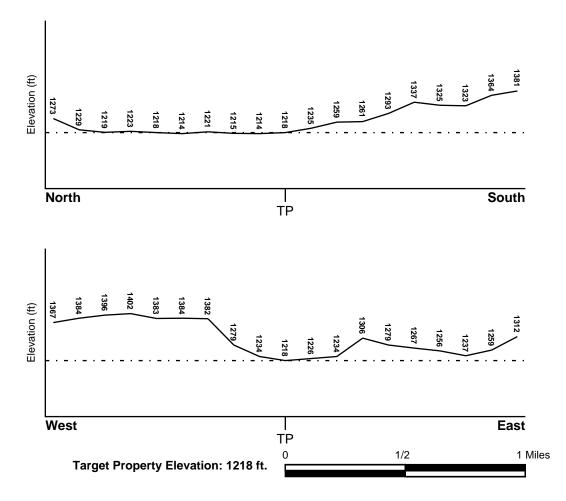
TOPOGRAPHIC INFORMATION

Surface topography may be indicative of the direction of surficial groundwater flow. This information can be used to assist the environmental professional in forming an opinion about the impact of nearby contaminated properties or, should contamination exist on the target property, what downgradient sites might be impacted.

TARGET PROPERTY TOPOGRAPHY

General Topographic Gradient: General NE

SURROUNDING TOPOGRAPHY: ELEVATION PROFILES



Source: Topography has been determined from the USGS 7.5' Digital Elevation Model and should be evaluated on a relative (not an absolute) basis. Relative elevation information between sites of close proximity should be field verified.

HYDROLOGIC INFORMATION

Surface water can act as a hydrologic barrier to groundwater flow. Such hydrologic information can be used to assist the environmental professional in forming an opinion about the impact of nearby contaminated properties or, should contamination exist on the target property, what downgradient sites might be impacted.

Refer to the Physical Setting Source Map following this summary for hydrologic information (major waterways and bodies of water).

FEMA FLOOD ZONE

FEMA Flood Electronic Data

Target Property County ST LOUIS, MN

YES - refer to the Overview Map and Detail Map

Flood Plain Panel at Target Property:

2704160325C - FEMA Q3 Flood data

Additional Panels in search area:

2704160300C - FEMA Q3 Flood data

NATIONAL WETLAND INVENTORY

NWI Electronic

NWI Quad at Target Property

Data Coverage

KABUSTASA LAKE

YES - refer to the Overview Map and Detail Map

HYDROGEOLOGIC INFORMATION

Hydrogeologic information obtained by installation of wells on a specific site can often be an indicator of groundwater flow direction in the immediate area. Such hydrogeologic information can be used to assist the environmental professional in forming an opinion about the impact of nearby contaminated properties or, should contamination exist on the target property, what downgradient sites might be impacted.

Site-Specific Hydrogeological Data*:

Search Radius: 1.25 miles Status: Not found

AQUIFLOW®

Search Radius: 1.000 Mile.

EDR has developed the AQUIFLOW Information System to provide data on the general direction of groundwater flow at specific points. EDR has reviewed reports submitted by environmental professionals to regulatory authorities at select sites and has extracted the date of the report, groundwater flow direction as determined hydrogeologically, and the depth to water table.

 LOCATION
 GENERAL DIRECTION

 MAP ID
 FROM TP
 GROUNDWATER FLOW

 Not Reported
 The state of the

GROUNDWATER FLOW VELOCITY INFORMATION

Groundwater flow velocity information for a particular site is best determined by a qualified environmental professional using site specific geologic and soil strata data. If such data are not reasonably ascertainable, it may be necessary to rely on other sources of information, including geologic age identification, rock stratigraphic unit and soil characteristics data collected on nearby properties and regional soil information. In general, contaminant plumes move more quickly through sandy-gravelly types of soils than silty-clayey types of soils.

GEOLOGIC INFORMATION IN GENERAL AREA OF TARGET PROPERTY

Geologic information can be used by the environmental professional in forming an opinion about the relative speed at which contaminant migration may be occurring.

ROCK STRATIGRAPHIC UNIT

GEOLOGIC AGE IDENTIFICATION

Era: Precambrian Category: Stratified Sequence

System: Precambrian

Series: W metasedimentary rocks

Code: W (decoded above as Era, System & Series)

Geologic Age and Rock Stratigraphic Unit Source: P.G. Schruben, R.E. Arndt and W.J. Bawiec, Geology of the Conterminous U.S. at 1:2,500,000 Scale - a digital representation of the 1974 P.B. King and H.M. Beikman Map, USGS Digital Data Series DDS - 11 (1994).

DOMINANT SOIL COMPOSITION IN GENERAL AREA OF TARGET PROPERTY

The U.S. Department of Agriculture's (USDA) Soil Conservation Service (SCS) leads the National Cooperative Soil Survey (NCSS) and is responsible for collecting, storing, maintaining and distributing soil survey information for privately owned lands in the United States. A soil map in a soil survey is a representation of soil patterns in a landscape. Soil maps for STATSGO are compiled by generalizing more detailed (SSURGO) soil survey maps. The following information is based on Soil Conservation Service STATSGO data.

Soil Component Name: CONIC

Soil Surface Texture: gravelly - sandy loam

Hydrologic Group: Class C - Slow infiltration rates. Soils with layers impeding downward

movement of water, or soils with moderately fine or fine textures.

Soil Drainage Class: Well drained. Soils have intermediate water holding capacity. Depth to

water table is more than 6 feet.

Hydric Status: Soil does not meet the requirements for a hydric soil.

Corrosion Potential - Uncoated Steel: LOW

Depth to Bedrock Min: > 20 inches

Depth to Bedrock Max: > 40 inches

	Soil Layer Information										
	Boundary			Classi	fication						
Layer	Upper Lower		Soil Texture Class	AASHTO Group Unified Soil		Permeability Rate (in/hr)	Soil Reaction (pH)				
1	0 inches	15 inches	gravelly - sandy loam	Granular materials (35 pct. or less passing No. 200), Silty, or Clayey Gravel and Sand.	COARSE-GRAINED SOILS, Sands, Sands with fines, Silty Sand.	Max: 6.00 Min: 2.00	Max: 6.00 Min: 3.60				
2	15 inches	30 inches	gravelly - sandy loam	Granular materials (35 pct. or less passing No. 200), Silty, or Clayey Gravel and Sand.	COARSE-GRAINED SOILS, Sands, Sands with fines, Silty Sand.	Max: 0.20 Min: 0.06	Max: 6.00 Min: 4.50				
3	30 inches	34 inches	unweathered bedrock	Not reported	Not reported	Max: 20.00 Min: 0.01	Max: 0.00 Min: 0.00				

OTHER SOIL TYPES IN AREA

Based on Soil Conservation Service STATSGO data, the following additional subordinant soil types may appear within the general area of target property.

Soil Surface Textures: muck

unweathered bedrock fine sandy loam

clay

sandy loam

Surficial Soil Types: muck

unweathered bedrock

fine sandy loam

clay

sandy loam

Shallow Soil Types: sandy loam

Deeper Soil Types: gravelly - sandy loam

very gravelly - coarse sand

muck stratified clay sand

LOCAL / REGIONAL WATER AGENCY RECORDS

EDR Local/Regional Water Agency records provide water well information to assist the environmental professional in assessing sources that may impact ground water flow direction, and in forming an opinion about the impact of contaminant migration on nearby drinking water wells.

WELL SEARCH DISTANCE INFORMATION

DATABASE SEARCH DISTANCE (miles)

Federal USGS 1.000

Federal FRDS PWS Nearest PWS within 1 mile

State Database 1.000

FEDERAL USGS WELL INFORMATION

LOCATION MAP ID WELL ID FROM TP

No Wells Found

FEDERAL FRDS PUBLIC WATER SUPPLY SYSTEM INFORMATION

MAP ID WELL ID LOCATION FROM TP

No PWS System Found

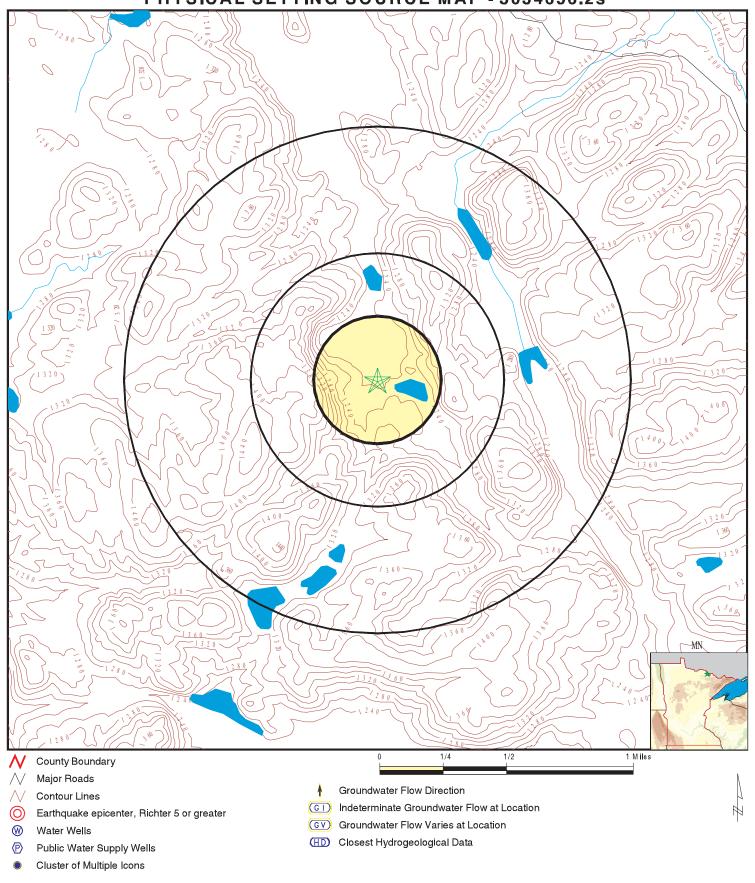
Note: PWS System location is not always the same as well location.

STATE DATABASE WELL INFORMATION

MAP ID WELL ID FROM TP

No Wells Found

PHYSICAL SETTING SOURCE MAP - 3034656.2s



SITE NAME: Hunting Club Land ADDRESS: T66 R17 SEC 17 Orr MN 55771

LAT/LONG: 48.2023 / 92.5567 Polymet Mining Incorporated

CLIENT: Polymet Min CONTACT: Kevin Pylka INQUIRY#: 3034656.2s

DATE: April 08, 2011 8:48 am

GEOCHECK®-PHYSICAL SETTING SOURCE MAP FINDINGS RADON

AREA RADON INFORMATION

State Database: MN Radon

Radon Test Results

Zipcode	Num Tests	Minimum	Maximum	Average	# > 4 pCi/L	# < 4 pCi/L
55771	19	0.0	13.2	4.5	9	10

Federal EPA Radon Zone for ST LOUIS County: 2

Note: Zone 1 indoor average level > 4 pCi/L.

: Zone 2 indoor average level >= 2 pCi/L and <= 4 pCi/L.

: Zone 3 indoor average level < 2 pCi/L.

Federal Area Radon Information for Zip Code: 55771

Number of sites tested: 8

Area Average Activity % <4 pCi/L % 4-20 pCi/L % >20 pCi/L

Living Area - 1st Floor 1.700 pCi/L 100% 0% 0%

Living Area - 2nd Floor Not Reported Not Reported Not Reported Not Reported Basement 88% 0%

3.625 pCi/L 12%

PHYSICAL SETTING SOURCE RECORDS SEARCHED

TOPOGRAPHIC INFORMATION

USGS 7.5' Digital Elevation Model (DEM)

Source: United States Geologic Survey

EDR acquired the USGS 7.5' Digital Elevation Model in 2002 and updated it in 2006. The 7.5 minute DEM corresponds to the USGS 1:24,000- and 1:25,000-scale topographic quadrangle maps. The DEM provides elevation data with consistent elevation units and projection.

HYDROLOGIC INFORMATION

Flood Zone Data: This data, available in select counties across the country, was obtained by EDR in 2003 & 2009 from the Federal Emergency Management Agency (FEMA). Data depicts 100-year and 500-year flood zones as defined by FEMA.

NWI: National Wetlands Inventory. This data, available in select counties across the country, was obtained by EDR in 2002 and 2005 from the U.S. Fish and Wildlife Service.

HYDROGEOLOGIC INFORMATION

AQUIFLOW^R Information System

Source: EDR proprietary database of groundwater flow information

EDR has developed the AQUIFLOW Information System (AIS) to provide data on the general direction of groundwater flow at specific points. EDR has reviewed reports submitted to regulatory authorities at select sites and has extracted the date of the report, hydrogeologically determined groundwater flow direction and depth to water table information.

GEOLOGIC INFORMATION

Geologic Age and Rock Stratigraphic Unit

Source: P.G. Schruben, R.E. Arndt and W.J. Bawiec, Geology of the Conterminous U.S. at 1:2,500,000 Scale - A digital representation of the 1974 P.B. King and H.M. Beikman Map, USGS Digital Data Series DDS - 11 (1994).

STATSGO: State Soil Geographic Database

Source: Department of Agriculture, Natural Resources Conservation Services

The U.S. Department of Agriculture's (USDA) Natural Resources Conservation Service (NRCS) leads the national Conservation Soil Survey (NCSS) and is responsible for collecting, storing, maintaining and distributing soil survey information for privately owned lands in the United States. A soil map in a soil survey is a representation of soil patterns in a landscape. Soil maps for STATSGO are compiled by generalizing more detailed (SSURGO) soil survey maps.

SSURGO: Soil Survey Geographic Database

Source: Department of Agriculture, Natural Resources Conservation Services (NRCS)

Telephone: 800-672-5559

SSURGO is the most detailed level of mapping done by the Natural Resources Conservation Services, mapping scales generally range from 1:12,000 to 1:63,360. Field mapping methods using national standards are used to construct the soil maps in the Soil Survey Geographic (SSURGO) database. SSURGO digitizing duplicates the original soil survey maps. This level of mapping is designed for use by landowners, townships and county natural resource planning and management.

LOCAL / REGIONAL WATER AGENCY RECORDS

FEDERAL WATER WELLS

PWS: Public Water Systems

Source: EPA/Office of Drinking Water

Telephone: 202-564-3750

Public Water System data from the Federal Reporting Data System. A PWS is any water system which provides water to at least 25 people for at least 60 days annually. PWSs provide water from wells, rivers and other sources.

PHYSICAL SETTING SOURCE RECORDS SEARCHED

PWS ENF: Public Water Systems Violation and Enforcement Data

Source: EPA/Office of Drinking Water

Telephone: 202-564-3750

Violation and Enforcement data for Public Water Systems from the Safe Drinking Water Information System (SDWIS) after

August 1995. Prior to August 1995, the data came from the Federal Reporting Data System (FRDS).

USGS Water Wells: USGS National Water Inventory System (NWIS)

This database contains descriptive information on sites where the USGS collects or has collected data on surface water and/or groundwater. The groundwater data includes information on wells, springs, and other sources of groundwater.

STATE RECORDS

Minnesota Groundwater Database

Source: Minnesota Geological Survey County Water Well Index (CWI)

Telephone: 612-627-4780

OTHER STATE DATABASE INFORMATION

RADON

State Database: MN Radon Source: Department of Health Telephone: 651-215-0909 Radon Test Results

Area Radon Information

Source: USGS

Telephone: 703-356-4020

The National Radon Database has been developed by the U.S. Environmental Protection Agency

(USEPA) and is a compilation of the EPA/State Residential Radon Survey and the National Residential Radon Survey. The study covers the years 1986 - 1992. Where necessary data has been supplemented by information collected at

private sources such as universities and research institutions.

EPA Radon Zones

Source: EPA

Telephone: 703-356-4020

Sections 307 & 309 of IRAA directed EPA to list and identify areas of U.S. with the potential for elevated indoor

radon levels.

OTHER

Airport Landing Facilities: Private and public use landing facilities

Source: Federal Aviation Administration, 800-457-6656

Epicenters: World earthquake epicenters, Richter 5 or greater

Source: Department of Commerce, National Oceanic and Atmospheric Administration

STREET AND ADDRESS INFORMATION

© 2010 Tele Atlas North America, Inc. All rights reserved. This material is proprietary and the subject of copyright protection and other intellectual property rights owned by or licensed to Tele Atlas North America, Inc. The use of this material is subject to the terms of a license agreement. You will be held liable for any unauthorized copying or disclosure of this material.